SANTA CRUZ HARBOR

DREDGING & DISPOSAL OPTIONS STUDY (Phases 1 & 2)





Santa Cruz Port District

135 Fifth Avenue Santa Cruz, CA 95062

Prepared by:





307 Washington Street Santa Cruz, CA 95060

December 2011 M&N Job No: 7394

SANTA CRUZ HARBOR

DREDGING & DISPOSAL OPTIONS STUDY (Phases 1 & 2)

Prepared for:

Santa Cruz Port District

135 Fifth Avenue Santa Cruz, CA 95062

Prepared by:

Moffatt & Nichol

2185 No California Blvd., Ste 500 Walnut Creek, CA 94596 (925) 944-5411

Kinnetic Laboratories

307 Washington Street Santa Cruz, CA 95060 (831) 457-3950

December 2011

M&N Job No: 7394



2185 N. California Blvd., Ste 500 Walnut Creek, CA 94596-3500

(925) 944-5411 Fax (925) 944-4732 www.moffattnichol.com

December 21, 2011

Marian Olin Santa Cruz Port District 135, 5th Avenue Santa Cruz, CA 95062

Subj: Final Report Dredging and Disposal Options Study – Phases 1 & 2 M&N File No: 7394

Dear Ms. Olin:

We are pleased to provide you with the Final Report for the subject study. It has been a pleasure working with you and the District on this project, and we appreciate the opportunity to provide our services to the Port District.

We look forward to assisting the District on this or other projects in the future. Should you have any questions on the report, please contact me.

Sincerely,

MOFFATT & NICHOL

Dilip Trivedi, Dr.Eng., P.E Principal / Project Manager

CC	DNI	ENIS	
1.	INT	RODUCTION	1
	1.1	Background	1
	1.2	Purpose	2
	1.3	Scope of Work	2
2.	SUN	IMARY OF EXISTING CONDITIONS	3
	2.1	Physical Setting	3
	2.2	Coastal Processes	4
	2.3	Dredging and Disposal Operations	5
	2.4	Monitoring of Hydrogen Sulfide Emissions / Odor	6
	2.5	Summary Of Permit Conditions	7
3.	SUR	RVEY OF OTHER HARBORS / MARINAS	10
	3.1	Survey Method	10
	3.2	Survey Results	12
	3.3	Evaluate Current Dredging / Disposal Practice at Santa Cruz Harbor	13
4.	POT	ENTIAL MODIFICATIONS TO CURRENT PRACTICES	15
	4.1	Description of Potential Modifications	16
		4.1.1 Seawater Spray System	16
		4.1.2 Poor Boy Degasser	16
		4.1.3 Degassing Eductor or Booster Pump	17
		4.1.4 Cutter-Head Sweeps	18
		4.1.5 Pre-Dredge Plowing or Jetting	19
		4.1.6 Upcoast Sand Trap	20
		4.1.7 Extend Jetties	21
		4.1.8 Offshore Pipeline	21
		4.1.9 Dry-Zone Disposal Diffusers	22
	4.2	Evaluation of the Potential Modifications	23
5.	SUN	IMARY & RECOMMENDATIONS	26
6.	REF	ERENCES	

APPENDICES

- A. Vegetation Observations At Santa Cruz Harbor (Storm of March 24-25, 2011)
- B. Dredged Material Disposal Pipeline Layout
- C. Survey of Other Harbors / Marinas

Santa Cruz Harbor Dredging & Disposal Options Study (Phases 1 & 2)

- D. Observations of Recreational Use of Beach During Nourishment Operations
- E. Potential Modifications Special Equipment

TABLES

Table 1:	Permit Conditions Summary	8-9
Table 2:	Summary Results of Other Harbors / Marinas Survey	11
Table 3:	Assessment of Current Operations at Santa Cruz Harbor	14
Table 4:	Summary of Potential Modifications to Existing Practices	24
Table 5	Evaluation of Potential Modifications to Existing Practices	25

FIGURES

- Figure 1: Santa Cruz Harbor Location Map
- Figure 2: Santa Cruz Harbor Looking West
- Figure 3: Twin Lakes Beach
- Figure 4: Location of Nearby Kelp Beds (Sandoval Assoc., 2011)
- Figure 5: Dredging Operations at Santa Cruz Harbor
- Figure 6: Beach Disposal
- Figure 7: Sand Placement on Beach
- Figure 8: Sand Moved to Upper Beach via Dozers
- Figure 9: Seawater Spray System
- Figure 10: Poor Boy Degasser
- Figure 11: ALT A Eductor on Dredge Suction Line
 - ALT B Booster Pump on Shore Pipeline
- Figure 12: Cutter Head Sweeps
- Figure 13: Predredge Plowing or Jetting
- Figure 14: Restore Upcoast Sand Trap with Downcoast Offshore Disposal Site
- Figure 15: Offshore Disposal Pipeline Plan
- Figure 16: Offshore Disposal Pipeline Sections
- Figure 17: Dry Zone Disposal Plan
- Figure 18: Dry Zone Disposal Section

1. INTRODUCTION

1.1 Background

This report provides a review of the current dredging/disposal practices at Santa Cruz Harbor, a survey of other harbors with similar characteristics as Santa Cruz Harbor, and an assessment of other potential options that could be implemented to augment or modify current practices. The objective of this study is to determine whether feasible and cost effective alternatives exist to maintain the Federal entrance channel and berths to its design and optimum navigable depths, while minimizing odorous sulfide releases and equipment operations and infrastructure on the east beach. A key aspect of the overall study was to gather information on the dredging and disposal practices at other similar harbors/marinas and compare them to those at Santa Cruz, and determine if viable options exist.

Santa Cruz Harbor is located at the northern end of Monterey Bay as presented in Figure 1. The Harbor has been in operation since 1964; the US Army Corps of Engineers maintained navigation via frequent dredging, but high sedimentation rates prevented year-round navigation access. In 1986, dredging practices changed, with the Port District maintaining year round access using its own dredge acquired in a joint venture between the Port District and U.S. Army Corps of Engineers. Due to the high rate of longshore transport from west to east, sand moves around the tip of the west jetty and deposits within the harbor entrance. The Santa Cruz Port District (District) dredges the channel and places material in the specified disposal zone east of the harbor on the beach or in adjacent nearshore and offshore areas, where the sand would have deposited in the absence of the harbor. This annual dredging is typically referred to as *bypassing*, which is a means to restore natural sand transport around an inlet. This is not unlike many other marinas, harbors or ports around the world, including several along the California coastline.

The District uses its two dredges to maintain the inner harbor and the entrance channel. However, the entrance channel sediment frequently contains decomposing organic material that can emit hydrogen sulfide (H_2S) gas, which has led to challenging issues related to nuisance odor. Local odor complaints resulted in a Health Consultation by the U.S. Department of Health and Human Services (2007), which found that there were no associated health risks. In response to complaints, however, the Monterey Bay Unified Air Pollution Control District issued a Hydrogen Sulfide Nuisance Prevention Protocol permit. The Port District's operational practices for placing sand directly on the east beach have been impacted by this permit protocol. The Santa Cruz Port District must now operate under strict emission limitations imposed by the Monterey Bay Unified Air Pollution Control District permit.

These limitations due to H_2S nuisance-level odor have significantly influenced operational practices and costs for by-passing sediments dredged from the harbor entrance. A method to dispose material in the nearshore (surf zone) minimizes H_2S emissions. The District has devised methods to address this issue by disposing material in the nearshore environment, below the tide line, because H_2S is water soluble. However, this requires anchoring operations by the Port workboat in the surf zone which can be risky depending upon surf conditions. This practice also does not place the sand immediately on the beach, which is optimal for beach replenishment. The District's operational practice is to place materials that are lower in sulfides directly on the beach, and to switch to offshore disposal when excessive sulfide emissions occur. Thus the District needs to carefully monitor air emissions during the dredging operations. In practice, air monitoring requires additional personnel and costs for the dredging operations and also results in frequent shutdowns of beach disposal for all day as required by the permits. Dredging operations thus are less efficient.

These methods have been implemented over the past several years with regulatory approvals for the dredging and disposal practices. At the same time, year-round safe passage for vessels in the entrance channel has been maintained for the most part. However, in light of the sensitive marine resources and public use of the beach, the State Coastal Commission asked the Port District to have its dredging and disposal practices evaluated by external experts, particularly the issues related to disposal practices associated with annual dredging. The District has also prepared several monitoring and marine resource evaluation studies to demonstrate that ongoing practices are not detrimental to the environment, and has also substantially modified its disposal strategy in recent years.

1.2 Purpose

The primary objectives of this study are to review the District's current entrance channel dredging and disposal practices, compare them to an industry standard by surveying other similar harbors, evaluate the benefits and potential adverse effects of its current practices, and explore potential alternatives to District's dredging/disposal practices.

1.3 Scope of Work

The Scope of Work for this study includes the following tasks:

- 1. *Review Santa Cruz Port District's Current Practices.* This task includes a review and assessment of current dredging/disposal practices at the harbor and regulatory requirements (dredging costs, regulatory oversight, and impacts on public use of beach and on marine resources).
- 2. Survey and Review Dredging/Disposal Practices near Urbanized Areas for Other Harbors. This task included conducting a survey of dredging/disposal practices at other harbors or marinas in an urban setting that have oceanographic conditions similar to Santa Cruz Harbor, and objectively compare Santa Cruz's current dredging and disposal practices to the other surveyed harbors.
- 3. *Identify and Evaluate Potential Modification Options to Current Practices.* This task includes identifying and evaluating potential modifications to current practices to reduce adverse effects on recreational and marine resources, and to improve efficiency and performance.

2. SUMMARY OF EXISTING CONDITIONS

The objective of this task is to review the dredging and disposal practices at Santa Cruz Harbor by meeting with District staff to summarize operational conditions, the location and occurrence of kelp and other fine grained material, and operational challenges associated with timing and location of dredging and disposal. In addition, dredging permit conditions from various agencies for Santa Cruz Harbor were reviewed and are summarized in this section.

One of the first steps to accomplishing the review is to understand the physical processes that drive the movement of sediments by using local knowledge and prior studies, and to evaluate the distribution and transport mechanism by which the source organics (kelp) enters the entrance channel sediment.

2.1 Physical Setting

Santa Cruz Harbor is located at the northern end of Monterey Bay, about 70 miles south of San Francisco. Due to its orientation, shoreline locations are exposed to varying degrees to waves arriving from several directions. The harbor is situated in an area of relatively high net littoral transport (between 300,000 and 500,000 cubic yards per year from west to east). This transport is the primary contributor of sand to the harbor entrance (USACE 1992).

The Harbor is designated by the State of California and by the federal government as a "harbor of refuge," which means it serves mariners needing to find safe haven from storms or from other emergency circumstances they experience at sea. Therefore, its mission is to provide a year round, useable and safe channel for transit in and out of the harbor for recreational, commercial traffic, and marine rescue service purposes.

The harbor, including the jetties and harbor entrance channel, was constructed in 1963 as a partnership between the US Army Corps of Engineers and the Port District. Since jetty construction, sand accumulates annually west of the west jetty (forming Seabright Beach), effectively becoming a sand trap area (see Figure 2). The downcoast beach (Twin Lakes Beach, see Figure 3) does not receive the sand that would otherwise move there, and annual bypassing is performed by the District. The sediment is allowed to come into the entrance channel and then dredged by the District's hydraulic dredge. Bypassing of the harbor entrance is essential to the maintenance of harbor facilities, as well as for the protection of the adjacent Twin Lakes State Beach, County roads and residential properties from damage by beach erosion.

The Inner harbor is also dredged periodically, but the sediment source is primarily upland from the local watersheds (Arana Gulch), and as such consists of a higher percentage of finegrained sediment compared to the entrance channel. The San Lorenzo River, which is upcoast (west of harbor entrance), also contributes a significant amount of sediment including organics and debris to the entrance channel that affects the ability to bypass sand to the downcoast beaches.

Offshore, the Monterey Bay coast is a mix of sand and rocky habitats, including major kelp beds. The Santa Cruz Harbor is located adjacent to the Monterey Bay National Marine Sanctuary, which includes expansive kelp forests (see Figure 4). Although some individual kelp can persist for up to three years, the overall structure of the kelp forest is very dynamic. Kelp canopy cover varies seasonally. It is thickest in late summer and thins or disappears in winter when large swells and old age combine to remove weakened adults. Some of this kelp is then washed up along the shoreline, including within the harbor entrance and thus becomes the source of kelp detritus in the dredged material. During the following spring, the next generation of kelp takes advantage of the thin canopy cover and increase in available light to grow rapidly.

Observations of terrestrial and marine organic debris from the river, in the coastal waters, and on nearby beaches were made during a major storm on March 24-25, 2011, including material that was transported downcoast from the sediment trap area (Seabright Beach). A more detailed summary of these observations are included in Appendix A. This storm raised the stage of the San Lorenzo River from a base flow of less than 70 cubic feet/sec to 10,000 cubic feet/sec and was discharging water laden with sediment, trees, timber, brush and other terrestrial debris into the coastal waters. The storm was accompanied by high surf which transported both terrestrial and marine organic matter along the beaches and presumably into the harbor entrance. The waves also cut a considerable amount of sand from the downcoast beach, most notably from immediately downcoast of the east jetty. Materials thrown over the breakwater from the upcoast sand trap area were predominantly of marine origin heavy with sea grasses and algae. The debris on the downcoast beach also was heavily of marine origin, containing a lot of kelp and other marine algae. Presumably, these observations are indicative of the organic materials that entered the harbor entrance along with sand from the upcoast area.

2.2 Coastal Processes

The harbor is exposed to Northern Hemisphere swell, Southern Hemisphere swell, and seas generated by local winds, which result in a high net littoral transport. Because the harbor is sheltered by Point Santa Cruz to the west and by Point Cypress at the south end of Monterey Bay, waves arriving at the harbor entrance have refracted considerably, with most waves arriving at the site from the southwest (between 200 and 230 degrees) with heights significantly reduced from their deep water values.

The nearshore area is located within the boundary of the Monterey Bay National Marine Sanctuary (MBNMS). The beach areas adjacent to the mean high water line are either Port District property or state (Twin Lakes State Beach), which is owned and managed by the California Department of Parks and Recreation with a permit for use issued to the Port District. The Port District leases tidelands and submerged lands from State Lands.

The Santa Cruz Small Craft Harbor lies within the Santa Cruz littoral cell, which extends from Pillar Point in Half Moon Bay south to the Monterey Bay submarine canyon. The majority of sediment enters the littoral cell through major rivers and local tributaries during winter rainstorms occurring primarily from November to March. While the absolute values for sediment sources, sediment sinks, and sediment transport rates are not fully understood, researchers agree that there is a net deficit of sand in the system (Sea Engineering and Moss Landing Marine Laboratories 2008).

Nearshore sediment transport in the northern Monterey Bay is driven by waves and wave induced currents (M&N 1978, USACE 1992). Sediments entering the ocean are sorted by the forces of waves and currents based on differences in grain size, density, and shape. Sediments larger than 180 microns travel in the littoral drift, or are deposited on beaches in the Santa Cruz area. Fine clay and silt sediments are transported offshore to the continental shelf, where they are deposited in abundance along a mid-shelf mud belt. The high-energy nature of the coastline (especially in the winter months from November to April) is of sufficient magnitude to suspend the majority of silt and clay sediment delivered to the study area.

The primary sediment transport direction is southeastward past the harbor because the primary source of waves is from the northwest (Northern Hemisphere swell). During January,

February, and March, local seas tend to cause a reversal, similar to that found for the Southern Hemisphere swell, but of significantly weaker magnitude (M&N 1978).

USACE (1992) cites several previous studies which developed estimates of sediment transport; these ranged from 61,500 to 500,000 CY per year. Recent estimates indicate that an average of approximately 262,000 CY of sand is transported southeastward past the Santa Cruz Harbor every year as littoral drift (Sea Engineering and Moss Landing Marine Laboratories 2008). Much of this deposits within the entrance channel. Other modes of shoaling are via leakage through voids in the entrance channel jetties, wind transport over the jetties, and seasonal influx. These have been estimated to be 13,000 CY, 7,000 CY, and 10,000 CY per year, respectively (USACE 1992). The sum total of sediment input to the harbor entrance is nearly 300,000 CY per year. About 80% of this shoaling occurs between December and April.

A review of survey records provided by the District shows that between May and November of 2010, the entrance channel shoaled by about 4 feet. However, a single 12 day period between December 14th and 26th resulted in shoaling of 5 to 10 feet within the entrance channel, which resulted in closure of the entrance channel for a brief period until depths were restored by dredging. Discussions with Port staff also confirmed that individual storm events between December and April have a high transport potential. Therefore, dredging activities have to continue through the winter as opposed to a one-time dredge episode for the entire entrance channel.

2.3 Dredging and Disposal Operations

The current dredging system (Figures 5 through 8) for the harbor entrance consists of a floating hydraulic dredge system that is owned by the Santa Cruz Port District. It has operated since 1986, from November to April of each year by Port District crew. During the most recent 10-year period, dredge volumes have averaged approximately 270,000 cubic yards per year. Current permits authorize dredging of the entrance channel to a design depth of 22 feet below mean lower low water (MLLW).

Dredged material from the harbor entrance and federal channel is primarily disposed onto the beach east of the harbor or in the adjacent near shore area. Sediments dredged from the harbor entrance and inner harbor differ in composition and presence of organic material. Materials dredged from the entrance and channel are typically composed of material with a content of 80% or greater sand. Decaying organic material (kelp and sea-grass) also is found in these sediments, which can produce unpleasant odors because of the release of H₂S as it decays. When the dredged material consists of coarse sand that is free of organics, it is placed higher up on the beach to increase the usable recreational beach. Onshore disposal occurs on the beach (dry zone) or below the surf line (within the surf zone) along Harbor Beach and Twin Lakes State Beach (Figure 8) from the east harbor jetty to approximately 12th Avenue. Additionally, the Port District, when asked by the County of Santa Cruz or State Parks, will re-supply the beach with sand if severe storms threaten 7th Avenue or East Cliff Drive.

However, in order to protect against odor emissions, even in predictably organic-free sand, the Port District discharges sandy material in the surf zone and nearshore sites over 98% of the time (SC Port District 2010). This often requires use of a tractor to push sand up on the receiving beach. The surf zone and nearshore disposal allows the water-soluble H_2S sufficient residence time to off-gas underwater. Nearshore disposal extends approximately 200 feet seaward of the water line, by use of an unanchored disposal pipeline. Dredged material is pumped through a submerged 16-inch pipe that runs most of the length of the harbor and then

Santa Cruz Harbor Dredging & Disposal Options Study (Phases 1 & 2)

along a 1,500 foot stretch of beach from the east harbor jetty to 12th Avenue. Current practice is to have most of this pipe buried in the sand along the upper beach with the flexible end moved by a bulldozer to access different points on the beach as necessary for sand placement. A second line controlled by valves goes out along the eastern breakwater and out to a buried anchor submerged offshore in the surf zone for nearshore placement. This movable flexible pipeline is stored at the base of the beach beneath East Cliff Drive roadway. Various discharge points between 5th Avenue and 12th Avenue can be accessed to best utilize wind, wave and tide conditions.

From 1997 to 2007, surfzone and nearshore disposal occurred via an unanchored pipeline traversing the beach and surfzone east of the Harbor at Twin Lakes Beach, to a location approximately 70 yards from the shoreline. The District also maintains an anchored offshore discharge line off the beach, but safety issues related to tending the pipe, the pipe burying itself, pipeline breakages, and shoaling of offshore areas including the navigation channel prevent the pipe from being continuously offshore. In December 2006, the California Coastal Commission approved the multiple pipeline configuration which formalized the disposal practices which had historically occurred between the east harbor jetty to 12th Avenue. A drawing depicting various disposal options for this pipeline is provided in Appendix B. Each of the three configurations allow multiple discharge points. Only one pipeline configuration and discharge point was in use at any one time. The pipes could be pushed directly into the ocean approximately 200 feet seaward, thereby accomplishing the H₂S suppression. The reconfigured offshore pipelines were not to be anchored to the seafloor, but were installed and pushed into the water on a daily basis. The discharge point is monitored and adjusted throughout each day of operation to ensure adequate water depth.

The purpose of this pipeline configuration is to provide the Port District with the flexibility to respond quickly to changing oceanographic conditions to reduce the amount of beach discharge to a minimal amount in order to comply with the Air Board's hydrogen sulfide protocol. In addition, these non-anchored pipelines were able to place sediment where it would reduce the opportunity for material to re-enter the harbor mouth, which has been a problem periodically with the anchored offshore disposal pipeline placed immediately east of the jetty. Finally, this configuration eliminates the downtime caused by the anchored pipe being constantly buried by its own heavy sand discharge.

The dredging operation requires the Port District to operate a D5-type tractor on Harbor Beach and on Twin Lakes State Beach to position and maintain the discharge pipes. The District also operates the tractor on the beach to: 1) protect the existing, permanent discharge pipe, 2) establish a discharge zone for onshore disposal at Harbor Beach, and 3) push sand to the upper beach after placement near the tide line, and 4) create a flow line for storm drainage from Schwann Lagoon as needed. The Coastal Commission has cited concerns that tractor operations can cause intermittent, temporary disruption to coastal access for pedestrians, swimmers, and/or surfers.

2.4 Monitoring of Hydrogen Sulfide Emissions / Odor

The Monterey Bay Unified Air Pollution Control District (MBUAPCD) has set a nuisance prevention protocol for discretionary dredging of 10 ppb H₂S on a 1-hour rolling average in the air at the boundary of the beach downwind of the discharge point, in response to complaints by neighbors about odor. If, during disposal operations, the 1-hour rolling average exceeds 10 ppb, surf zone disposal must shut down for the day, but may resume using the offshore disposal pipe. A shutdown can also occur if the emissions exceed the state's nuisance level of 30 ppb on a 1-hour rolling average. If the beach zone discharge is stopped as a result of either of the two situations mentioned, monitoring shall continue until the readings are below 10 ppb

rolling average and stay there for at least 10 minutes. If the beach discharge is terminated due to exceeding H_2S levels, the harbor district must contact the air district by fax, informing them of the termination, and include the following details: the readings that triggered the termination, the times the levels were exceeded, the time when beach discharge flow actually stopped, and all readings occurring until they returned to below 10 ppb. The District has two people on the beach with special, low-detection-limit handheld sensors linked to a computer by radio in the lifeguard stand with a third person to monitor air quality for hydrogen sulfide continuously while the dredge is in operation. Operations are frequently shut down when they hit hot spots in the harbor entrance that typically produce hydrogen sulfide emissions in excess of protocol or nuisance level limits.

The MBUAPCD permit also provides for an emergency declaration, which allows hydrogen sulfide emissions up to the state nuisance standard of 30 ppb for a one-hour rolling average. If that were to occur, the District must notify the MBUAPCD that an emergency situation exists (e.g., shoaled entrance conditions or other emergency situation), and that dredging will be performed under emergency provisions of the District's permit.

2.5 Summary Of Permit Conditions

Santa Cruz Harbor, under a 1986 Memorandum of Agreement with the U.S. Army Corps of Engineers, has maintained channel depths in the federal navigation channel using jointly-acquired dredging equipment. Entrance dredging and/or disposal require permits or authorizations from:

- U.S. Army Corps of Engineers / U.S. Environmental Protection Agency
- California Coastal Commission (CCC)
- California Regional Water Quality Control Board (RWQCB)
- State of California Department of Parks and Recreation
- Monterey Bay Unified Air Pollution Control District (APCD)
- Monterey Bay National Marine Sanctuary The MBNMS does not regulate dredging, but the disposal of dredged materials into the Sanctuary is subject to MBNMS authorization.

Permits differ in their emphasis, but generally the Port District is permitted to place dredged sediment east of the harbor, onto the beach or in the surfline (underwater), or at permitted upland disposal sites. The limit on entrance volume is 350,000 CY per year (CY/yr) and the majority of the sediment must have a minimum 80% sand content. This volume has been exceeded only once (2009-2010). There is currently a 10,000 CY/yr limit on inner harbor sediment with 80+% sand content, and a 3,000 CY limit on fine-grained material (50% to 79% sand content), though permits that increase annual volume but restrict the daily disposal rate of fine-grained material are pending. If additional disposal capacity is needed, the permit also allows up to 35,000 CY/yr of upland disposal at other permitted site(s).

Since the entrance channel sediment is mostly sand, the amount of sediment characterization is typically limited to physical (grain-size) tests on surface grab samples. As a result, very little data exists on the depth and pattern of organics, which is the primary cause of the H_2S issue when placing the material on the beach.

A summary of the entrance dredging and disposal restrictions and allowable construction window (timing) from these permits is provided below in Table 1 (Strelow 2009 and PN 2010-00015S).

Santa Cruz Harbor Dredging & Disposal Options Study (Phases 1 & 2)

Agency	Permit Conditions Relevant to Study	Timing		
USACE	Starting in the 2011-2012 season, permit modifications based on conditions described in USACE's Public Notice, and as summarized in Table 1B and Table 1C, is anticipated	See Table 1B and 1C below		
CCC	A 5-year Coastal Commission permit with the same conditions as included in the USACE's public notice referenced above is pending	See Table 1B and 1C below		
CA RWQCB	Similar to USACE for entrance material. Inner harbor same as Coastal Commission.	No conditions		
Dept of Parks and Recreation	Allows disposal of dredged Harbor materials onto portions of Twin Lakes State Beach through a surf line pipeline and for the temporary placement of related dredging equipment over portions of Twin Lakes State Beach. Incorporates provisions of Coastal Commission permit.	No disposal on Twin Lakes State Beach 1 week before and 1 week after Easter		
APCD	Places limits on hydrogen sulfide emissions	During disposal		
MBNMS	Provides consultation to USACE and restricts placement within Sanctuary limits defined disposal zone.	November 1 to April 30		

Table 1A. Permit Conditions Summary

Table 1B. USACE Permit Condition Summary for Federal Entrance Channel Dredging

Project Description

Dredge Santa Cruz Harbor federal entrance channel per 1958 legislative authority, and 1986 Cooperative Agreement between USACE and Santa Cruz Port District. Authorized depth ranges from 20-ft below MLLW near mouth to 15-ft below MLLW near the fuel dock. An additional 2-ft of overdepth is also allowed.

Material Classification:

Sandy (80% sand or greater)

Volume and Disposal Area Restrictions:

2,560,000 CY over 10 year's total. Disposal restricted to Nearshore Zone (littoral zone and on beach between East Jetty and 9th Avenue)

Disposal Timing Restrictions:

November 1 through April 30 of each year

Table 1C. USACE Permit Condition Summary for Inner-Harbor Dredging

Project Description:

Dredge North Harbor (Murray St Bridge to Arana Gulch culverts) and South Harbor (fuel dock to Murray St Bridge). Authorized depth ranges from 15-ft below MLLW near the launch ramp to 10-ft below MLLW further north, except immediately in front of Arana Gulch culverts where it is 16-ft below MLLW. An additional 2-ft of overdepth is also allowed.

Material Classification:

Varies based on location and timing, including:

- Type A (80% or greater sand)
- Type B (less than 80% sand)

Volume and Disposal Area Restrictions:

550,000 CY over 10 years total, with following additional restrictions:

- Nearshore Zone
 - o Up to 20,000 CY/yr of Type A material, or
 - Up to 10,000 CY/yr of silts/clays + 10,000 CY/yr of sand, at a rate not more than 550 CY of silts and clays per day
- Upland (any permitted site) or Offshore (SF-14)
 - Up to 35,000 CY/yr (material restrictions based on disposal site permits)

Disposal Timing Restrictions:

- Nearshore Zone
 - November 1 through April 30 for Type A material
 - October 1 through February 28 for Type B material
- Upland (any permitted site) or Offshore (SF-14)
 - Dredging restricted to November 1 through April 30 for Entrance Channel
 - o Dredging restricted to July 1 through April 30

3. SURVEY OF OTHER HARBORS / MARINAS

3.1 Survey Method

An initial task of this study was to conduct a survey of dredging/disposal practices at other harbors or marinas in urban settings that have oceanographic conditions similar to Santa Cruz Harbor.

Several marinas/ports/harbors in California which have jettied entrances, and known bypassing projects were contacted, and a Survey Questionnaire was sent to their representatives. The objective of the survey questionnaire was to gather information including dominant coastal processes, dredging demand, and dredging/disposal practices at these marinas/harbors, such that their dredging and disposal practices could be compared to the practices at Santa Cruz Harbor. The primary questions addressed the following criteria:

- 1. Coastal harbor providing year-round berthing for vessels at least 12' in draft
- 2. Near urbanized areas
 - Proximity to residential areas
 - Proximity to recreational/visitor-serving areas
- 3. Surrounding beaches subject to littoral drift and erosion
 - Beach nourishment required
 - Bluff erosion or other potential threat(s) to structures and resources
- 4. Channel depth maintenance method(s)
 - Recurring dredging/disposal
 - Permanent mechanical system (e.g. sand bypass)
 - Passive/structural system (e.g. jetties)
 - Ancilliary equipment used in operation
- 5. Dredging and disposal required
 - Frequency of dredging needs / volume dredged
 - Dredging/disposal regulated
- 6. Type of regulation if not in California, or lack of regulation (i.e. water quality, air quality, National Marine Sanctuary, Fish and Wildlife, etc.)

The results of the survey have been provided in Appendix C to this report, and a summary of the results is shown in Table 2. The table is coded based on the similarities (or differences) between the specific harbors/marinas and Santa Cruz Harbor. No shading or border indicates that the other harbor/marina has very similar conditions, dredging, and/or disposal practices as Santa Cruz Harbor. A shaded box with a dashed border indicates a partial similarity and a shaded box with a bold border indicates dissimilarity.

					Harbor/Marina (Listed from North to South Along California Coast)								
	Santa Cruz Harbor	Morro Bay Harbor	Santa Barbara Harbor	Ventura Harbor	Channel Islands Harbor	Port of Hueneme	Marina Del Rey	King Harbor	Newport Harbor	Dana Point Harbor	Oceanside Harbor	Mission Bay	- Tweed Harbor, Australia
astal harbor providing year-round berthing for ssels at least 10' in draft	yes	yes	yes	yes	yes	yes	yes	yes	yes	yes	yes	yes	yes
tied entrance channel	yes	yes	yes (attached breakwater)	yes <u>(and</u> detached breakwater)	yes	yes	yes <u>(and</u> detached breakwater)	yes (attached breakwater)	yes	yes (attached breakwater)	yes	yes	yes
close proximity to residential area	yes	partially	yes	yes	yes	no	yes	yes	yes	yes	partially	yes	yes
close proximity to recreational/visitor serving a	yes	yes	yes	yes	yes	partially	yes	yes	yes	yes	yes	yes	yes
rounding beaches subject to littoral drift and ision	yes	no (littoral drift is <u>bi</u> directional, only have seasonal erosion)	yes	yes (upcoast beach)	yes	yes	yes	yes	yes	yes	yes	no (San Diego River feeds downcoast beaches)	yes
rrance channel depth maintenance method	recurring dredging	recurring dredging	recurring dredging	recurring dredging	recurring dredging, entrance sand trap	recurring dredging	recurring dredging	recurring dredging	recurring dredging	recurring dredging	recurring dredging	recurring dredging	permanent sand bypassing, (following initial dredging)
rance channel dredging frequency	annually	annually	annually	annually	every two years	> 20 years	3-5 years	> 10 years	> 10 years	> 10 years	annually	> 20 years	year-round
rance channel dredge volume (cubic yards)	>200,000	80,000-140,000	>200,000	>200,000	1,000,000	<80,000	140,000-200,000	<80,000	<80,000	<80,000	140,000-200,000	>200,000	>200,000
edge material placed on downcoast beaches	yes	yes (placed on beaches both to north and south of harbor)	yes	yes*	yes	no (dredge material placed in CAD site); but CAD site material went to downcoast beach	yes*	yes	entrance channel material disposed offshore; inner bay mat'l placed on beach	yes*	yes	no (placed on upcoast beach)	yes
edge material discharge location on beach	dry beach and surfzone	surfzone	dry beach and surfzone	surfzone	dry beach and surfzone (?)	N/A for entrance channel dredge material, but CAD site material went to downcoast beach	dry beach (and nearshore)	surfzone	dry beach (inner bay material - very small quantities)	dry beach	dry beach and surfzone	dry beach	dry beach and surfzone
or present during dredge material discharge on acent beaches	yes	yes	yes	yes	no	N/A	no	no	yes - (inner bay dredge material)	yes	yes	yes	no mention of od
be of dredge operation	hydraulic	hydraulic, hopper, clamshell, barge- mounted excavator	hydraulic	hydraulic, clamshell, hopper	hydraulic	hydraulic	hydraulic, clamshell	hydraulic, clamshell	clamshell	hydraulic, clamshell	hydraulic	hydraulic	sand bypassing
	none	none	none	none	none	none	none	none	none	none	none	none	sand bypassing system - intake jetty and dischar

3.2 Survey Results

Twelve harbors/marinas were surveyed to understand their dredging and disposal practices and to glean any potential practices that could be implemented at Santa Cruz Harbor. Many of the surveyed harbors/marinas have dredging and disposal practices similar to Santa Cruz. The primary similarities are:

- Sediment from longshore littoral transport deposits within harbor/marina entrances;
- Harbor/marina entrances need to be dredged on a recurring basis to maintain safe navigational passage;
- Entrance channels are protected by jetties;
- Dredge material is used for sand nourishment on beaches adjacent to the harbor/marina;
- Use of hydraulic dredge equipment.

All of these harbors had similar urban settings and coastal environments to Santa Cruz Harbor. All had jettied entrance channels, significant littoral sediment transport, and the need to frequently dredge their entrance channels to maintain safe navigation. All except one placed the channel dredged material on adjacent beaches, either on the dry beach or within the surfzone. (The one exception was Port of Hueneme which disposed their dredge material at a confined aquatic disposal (CAD) site due to contamination concerns. Material dredged to create the CAD site was deposited on a downcoast beach).

Half of the harbors surveyed dredge their entrance channels on an annual or bi-annual basis. The types of equipment used were very similar for all harbors, with the exception of Tweed River Harbor in Australia, which had a significantly different bypassing operation. In 2001, a permanent sand bypass system that operates year round was constructed near the harbor entrance; it excavates sand upcoast of the harbor entrance via an "intake jetty" (a pier with submerged pumps) and pipes the slurry under the harbor entrance to downcoast beaches. The system is comprised of a 450 meter long "intake jetty" (pier) which collects sand trapped in a depression under the jetty with a series of ten submerged jet pumps. A slurry pit receives the sand slurry and concentrates the sand slurry to the required density. A sand transfer system draws sand from the slurry pit and pumps it through a 400 mm steel pipeline under the Tweed River to one of four outlets along downcoast beaches. The sand discharge system is similar to Santa Cruz Harbor in that it is comprised of a combination of permanently installed and above-ground temporary pipe. The system also provides for moving sand from time to time using trailer suction dredges. The construction cost of the system was \$23.3M (in 2001, Australian currency). A paper with further information about the Tweed River Harbor bypass system is provided in Appendix C.

Over time, many of the other harbors (over half) have experienced decaying marine life and/or kelp in their dredge disposal on adjacent beaches, but not on an ongoing basis. Two of the harbors cited the source of odor to be from decaying kelp. Santa Cruz Harbor is unique in that the sedimentation processes over the winter season require continuous dredging (versus a one-time, annual dredging event) and the fact that the odor from decaying marine life is regulated by the Air Pollution Control District.

3.3 Evaluate Current Dredging / Disposal Practice at Santa Cruz Harbor

The objective of this task was to evaluate current and future dredging needs as well as the ongoing disposal practices in light of the findings from the Task 1 survey, and objectively assess benefits (or adverse effects) of current practices. Evaluation criteria for the assessment included:

- Maintaining Santa Cruz Harbor's federal navigation channel to design depths and in the safest condition practical to ensure year-round access and refuge for recreational and commercial vessels.
- Maintaining safe passage year-round for marine rescue service providers,
- Accomplishing beach nourishment to the maximum extent practicable,
- Preserving or enhancing coastal access to the maximum extent practicable,
- Protecting marine resources to the maximum extent practicable,
- Ensuring that hydrogen sulfide emissions do not exceed levels allowed by the Monterey Bay Unified Air Pollution Control District.

The current dredging and bypassing operations at Santa Cruz Harbor fulfill two important objectives:

- Providing **safe harbor** and **navigation** to boaters; maintaining access to the harbor during winter months provides continued use of the harbor as a "harbor of refuge." This provides year round, useable and safe access to Monterey Bay for recreational, commercial, and marine rescue service purposes.
- Providing **recreational** uses by continuing the alongshore transport of sand meant for beaches downcoast of the harbor entrance (Twin Lakes Beach). Beach nourishment also facilitates beach recovery from seasonal erosion and storm damage.

Of particular interest to regulatory agencies are the impacts that the dredging and disposal operations could have on recreational users on the beach and in the water. During dredging and disposal operations, the beach remains open to the public. Beach nourishment operations are carried out November through April with minimal perceived impacts to public access, since the beach is less frequently used during these months due to inclement weather and/or wave conditions. Temporary, localized disruptions to full public use of the beach occur when the tractor is relocating the end of the discharge pipeline to abate odor issues. The pipeline configuration, both onshore and offshore, are well marked for safety purposes and do not permanently inhibit access or use of to the beach. Photographs showing recreational users on the beach during nourishment operations are provided in Appendix D.

Based on a review of the literature, site visits, meetings with Port District staff, and experience from other projects, an assessment of the Santa Cruz Harbor dredge and disposal practices is provided in Table 3.

Criteria	Assessment of Current Operations
Maintain federal navigation channel to design depths and in safest condition practical to ensure year-round access and refuge for recreational and commercial vessels	Current annual dredging operation strives to maintain 14 ft MLW as a minimum controlling depth through the dredging season, including frequency, duration, and timing need to continue to achieve this criteria
Maintain safe passage year-round for marine rescue service providers	Current annual dredging operations, including frequency, duration, and timing need to continue to achieve this criteria
Accomplish beach nourishment to the maximum extent practicable	Onshore and surfzone discharges achieve this criteria; however, the organics and subsequent H ₂ S emissions result in some nearshore disposal that may not immediately benefit Twin Lakes State Beach
Preserve or enhance coastal access to the maximum extent practicable	Coastal access is preserved and enhanced by nourishing the beach with dredged sand (bypassing). The organics and subsequent H ₂ S emissions during discharge operations require realignment of the pipe via dozers, which temporarily affects public use of the beach in localized areas. H2S mitigation measures result in some nearshore disposal operations that may not immediately benefit Twin Lakes State Beach
Protect marine resources to the maximum extent practicable	No issues have been identified
Hydrogen sulfide emissions do not exceed levels allowed by the Monterey Bay Unified Air Pollution Control District	Although this is unpredictable because of the nature of deposition of organics, current annual operations do achieve this criteria by discharging sediment into surfzone or nearshore areas

Table 3. Assessment of Current Operations at Santa Cruz Harbor

4. POTENTIAL MODIFICATIONS TO CURRENT PRACTICES

This section presents a description of potential modifications to current dredging/disposal practices. The modifications are intended to improve the entrance channel maintenance dredging operation by achieving one or more of the following objectives:

- A. Reduce the incidence of above threshold releases of Hydrogen Sulfide that trigger MBUAPCD protocol shut-down of dredging operations.
- B. Reduce the amount of flexible dredge discharge pipeline handling that requires dozer operation on the east beach.
- C. Reduce the need for dredged material rehandling and beach grooming that requires dozer operation on the east beach.

These objectives are implicitly recognized by the Operations Manual of the Santa Cruz Harbor Dredging Program, but are highlighted here because the potential modifications target elements of the dredging operation being reviewed by the Coastal Commission as part the Port District's 5-year permit renewal. In achieving these objectives the Port also hopes to enhance the efficiency of the entrance channel dredging operation to achieve greater economy without compromising safety. Furthermore the modifications must be coordinated with the Port's Inner Harbor Dredging which utilizes the same dredge plant at certain times and is also covered by the Port's Maintenance Dredging Permit.

The modifications that seek to reduce the release of hydrogen sulfide are particularly significant since two of the currently practiced disposal methodologies, anchored offshore and surf line (wet zone), which were developed to mitigate the hydrogen sulfide releases, also increased dozer operations on the beach. Hence if the hydrogen sulfide releases are reduced, an additional benefit will be a reduction in dozer operations. Further reduction in dozer operation should be possible based on the proposed modification of the dry zone (above surf-line) discharge methodology. The increase in the amount of dredged sand placed in the dry zone is desirable because it furthers the Port's (and the Coastal Commission's) goals of enhancing recreational access and protecting coastal bluffs from erosion along the beach east of the harbor.

The following descriptions of the potential modifications include the theory of operation, required equipment acquisition, an order of magnitude upfront cost, and recurring operations and maintenance cost estimates, and a brief discussion of risks associated with implementation of the modification. A subsequent comparison of the various modifications with the current practices may be used to determine if any modifications warrant further consideration. The modifications are categorized as follows:

Type A: Reduce Incidence of Hydrogen Sulfide Releases

Type B: Reduce Discharge Pipeline Handling Related Dozer Operations

Type C: Reduce Material Re-Handling/Grooming Related Dozer Operations

4.1 Description of Potential Modifications

4.1.1 Seawater Spray System

<u>Concept</u>: Provide seawater spray system to take up hydrogen sulfide at discharge point (Type A) and move discharge point to dry zone (Type B/C).

The Seawater Spray system consists of the following major components (see Figure 9):

- Screened seawater intake located close to the dredge suction to minimize concerns over seawater intake impacts
- Pump unit on dredge with requisite pipelining to deliver seawater to dredged material discharge point (on the dry beach)
- Spray nozzle to discharge seawater as a fine mist over the dredged material discharge

The theory of operation is that the hydrogen sulfide entrained in the dredged slurry, which volatilizes upon discharge and then travels downwind, will instead be re-dissolved by the seawater mist blanketing the discharge. The entrained hydrogen sulfide will then return with the run-off to the Bay. The system can be allowed to run continuously, or be activated intermittently by the leverman on the dredge when encountering a "pocket" likely to contain hydrogen sulfide.

The sizing of the system components will largely depend on the level of hydrogen sulfide in the dredge material and the efficacy with which the sprayer mist entrains the gas. This system will require additional investigation, first in the lab, then in field, to determine its efficacy. The sizing of the equipment will also be dependent on such tests. For concept level analysis, it is assumed that the capacity will be roughly equivalent to fire (3" pipe / 2 1/2" hose) flows.

The principal advantage of the system is its simplicity, which allows testing and eventual implementation at relatively low costs and can be utilized on an as-needed basis.

The principal short-coming is the uncertainty surrounding the efficacy of the system, which can only be resolved by performing a series of investigations. Further concern may surround the impact of the spray field on beach users, and of the seawater mist on downwind receptors.

The upfront cost consists of equipment purchase and installation for the seawater pump on the dredge, the delivery piping which could "piggy-back" on the dredge pipeline, and the sprayer apparatus at the point of discharge. The cost allowance is estimated to be \$137,000. The recurring cost is the incremental cost upon the current dredge operation to operate and maintain the seawater spray system. This cost is very approximate, with operations and maintenance estimated at \$110,000 per year.

4.1.2 Poor Boy Degasser

<u>Concept:</u> Provide "Poor Boy" Degasser in discharge pipeline to trap hydrogen sulfide (Type A) and move discharge point to dry zone (Type B/C)

The Poor Boy Degasser system consists of the following major components (see Figure 10):

- A 'poor boy' degasser (also known as a Mud-Gas separator or gas-buster for separating gas from drilling muds or similar slurries) inserted in the dredged material disposal pipeline, on-shore.
- A hydroxide (or equivalent) scrubber to purge Hydrogen Sulfide from the gas stream captured by the separator prior to release.

Santa Cruz Harbor Dredging & Disposal Options Study (Phases 1 & 2)

The theory of operation is that the hydrogen sulfide entrained in the dredged slurry when present in sufficient quantity to cause downwind problems can be separated from the slurry by a series of baffles in a large tank and captured by a gas scrubber. As with the spray system, it can be allowed to run continuously, or be activated intermittently on an as-needed basis.

The sizing of the system components will largely depend on the level of hydrogen sulfide in the dredged material. The sizing of the poor boy degasser is on the upper limit of typical equipment used in the drilling industry, being a tall cylinder about 8 ft in diameter and 20 ft tall, and the hydrogen sulfide scrubber is a specialized form of standard industrial gas scrubbers. If intermittent operation of the separator/scrubber is practical given the infrequent occurrence of excessive release of hydrogen sulfide, the limiting equipment may be suitable for brief periods of operation. In this case, the dredge pipeline will have to be outfitted to redirect the flow to the separator/scrubber when necessary.

The principal advantage of the system is its ability to capture hydrogen sulfide and prevent its release, but at an increased technologic sophistication that translates into greater cost for testing and eventual implementation. While the separator involves no moving parts, the scrubber requires considerable attention to insure proper operation (charging with fresh chemicals and disposal of spent liquor). The separator and scrubber equipment also represent a visual intrusion on the beach and the scrubber will require a power supply and blower to withdraw the hydrogen sulfide from the separator and pass it through the scrubber.

The equivalent to this system discussed in the Phase 1 study is the use of a hopper barge anchored in the entrance channel with a submerged dredged material discharge in its bin to minimize the release of hydrogen sulfide. The hopper bin when full will require rehandling of the dredged material by a separate pump/discharge pipeline. The bin may need to be covered to prevent release of hydrogen sulfide from the bin if it cannot be kept in solution. In this case, the scrubber will likely be needed as well.

The upfront cost consists of equipment purchase and installation for the poor-boy separator and the scrubber, including the tie-in piping to the dredge pipeline. The cost allowance is estimated to be \$327,000. The recurring cost is the incremental cost upon the current dredge operation to operate and maintain the separator/scrubber, including scrubber chemicals. This cost is very approximately \$185,000 per year.

4.1.3 Degassing Eductor or Booster Pump

<u>Concept:</u> Provide degassing eductor on the dredge pump suction line, or a booster pump in the discharge pipeline to trap hydrogen sulfide (Type A) and move discharge point to dry zone (Type B/C)

• The degasser system consists of the following alternatives with the respective major components (See Figure 11):

Alternate A: Eductor on Dredge Pump Suction Line

- Gas trap on dredge suction line in front of the pump with vacuum assist.
- Gas scrubber to purge hydrogen sulfide from the gas stream captured by the trap.

Alternate B: Booster Pump in Discharge Pipeline

- YOKOTA type air-water separating pump adapted for "mud-sand slurry, seawater" application.
- Gas scrubber to purge hydrogen sulfide from the gas stream captured by the separator.

Santa Cruz Harbor Dredging & Disposal Options Study (Phases 1 & 2)

The theory of operation for eductor Alternate A on the dredge is that the entrained gas at depth greatly expands in volume under the pump section and can be more easily separated from the slurry by a suitably configured box trap just in front of the pump. The box trap has a separate pump that maintains a suction on the trap to pull off the separated gas. The hydrogen sulfide can then be captured by a gas scrubber, or through underwater disposal as hydrogen sulfide is water soluble..

The theory of operation of the booster pump Alternate B on shore uses the process of centrifugal separation that naturally occurs in the impellor pump to advantage. The patented YOKOTA slurry pump incorporates an interlocked air-water separating impellor. The hydrogen sulfide gas can be stripped off and captured by a gas scrubber. As with the previous systems, it can be allowed to run continuously or activated intermittently on an as-needed basis.

The sizing of the system components will largely depend on the level of hydrogen sulfide in the dredged material. The sizing of the YOKOTA pump in particular is on the upper limit of the available capacity for slurry transfer, but the sizing is further complicated by its use as a booster in the existing pipeline (when no booster is actually required based on pipeline losses). The booster pump will require a power source; either a new suitably sized electric drop for an electric driven pump, or a diesel fuel system for a diesel driven pump. Scrubber limitations similar to those discussed for the poor boy degasser apply as well.

The principal advantage of the system is similar to the previous systems – ability to capture hydrogen sulfide and prevent its release. The eductor or the booster pump, and the scrubber will require regular attention. The booster pump may offer a lesser visual intrusion on the beach than the poor boy degasser, but the booster pump operation will produce another form of intrusion, particularly if a diesel driven pump is selected. The dredge-mounted eductor avoids any visual or other impact on the beach.

Although the YOKOTA pump has not been developed as a prime mover for a dredging plant, its capability may be considered in the event that the Port is considering a replacement dredge, or a major rebuild of its current plant. An eductor on the dredge suction line is common in the dredging industry, but the separated gas is normally vented to the atmosphere, not an option in this case. Subsea gas release may be an option, but this depends on the ability of sea water to "scrub" the gas before it surfaces. Further study and testing would be necessary to prove the method out.

The upfront cost consists of equipment purchase and installation for the separator (the eductor for Alternate A and the booster pump for Alternate B) and the scrubber, including the tie-in piping to the dredge pipeline. The cost allowance for the eductor is estimated to be \$245,000, and for the booster pump \$499,000. The recurring cost is an incremental cost upon the current dredging operation to operate and maintain the separator/scrubber, including scrubber chemicals. This cost is very approximately \$185,000 per year for Alternate A and \$203,000 for Alternate B.

4.1.4 Cutter-Head Sweeps

<u>Concept:</u> Perform cutter head sweeps in order to "meter" dredge intake of organic matter/ hydrogen sulfide (Type A) and move discharge point to dry zone (Type B/C)

The cutter head sweeps system consists of the following major components (See Figure 12):

• A cutter head dredge, which includes the option to refit the Port's existing dredge as a cutter head.

The theory of operation is that removing sediment in a number of lifts, and churning the material prior to pumping, will reduce the dredge intake of decomposing vegetation and hydrogen sulfide that apparently is responsible for the hydrogen sulfide releases.

They depth of the dredge face and hence the number of sweeps is based on the Seabright's capability with a cutter head (or a comparable contract dredge could be brought in to test the concept). Empirical testing involves the conduct of sweeping operations and correlation with the results of hydrogen sulfide monitoring. Substantial reduction in the number of Hydrogen Sulfide monitoring over threshold readings would be deemed a successful outcome.

The principal advantage of the system is similar to that of the seawater spray system – relative simplicity. However, the short-coming is similar as well – uncertainty surrounding the efficacy of the system, though the cutter head sweeps do not bring with it the spray field impacts on beach users or downwind receptors.

An additional concern is the impact of conducting cutter head sweeps on the efficiency of maintaining the channel; the current dredging practice which emphasizes potholing with the snorkel and suction pipe is less impacted by wave action as compared to cutter suction dredges, which are most effective where wave exposure is limited. Additionally, fouling of the cutterhead by kelp and other marine debris, as well as potential fish entrainment issues, could possibly emerge as potential issues.

The upfront cost consists of installing the original cutter head (the original equipment is assumed to be operational) on Seabright. The cost allowance is estimated to be \$41,000. The recurring cost is the incremental cost upon the current dredge operation for Seabright to function as a cutter head dredge for which we would apply an estimated increase of around 20%, or very approximately \$260,000 per year. If the port elects to use a contract cutter head dredge to conduct the testing rather than re-fit the Seabright, then the upfront costs would likely be greater since the contract cost would be in addition to the re-fit cost in the event the testing proves successful.

4.1.5 Pre-Dredge Plowing or Jetting

<u>Concept:</u> Perform predredge plowing or jetting to promote submerged release of organic matter/hydrogen sulfide (Type A) and move discharge point to dry zone (Type B/C)

The pre-dredge plowing (or jetting) system consists of the following major components (See Figure 13):

- A sufficiently powerful work boat to tow a plow (or equipped with powerful jetting pumps).
- A subsea plow capable of reaching the required depth (or jetting apparatus).

The theory of operation is that buried pockets of decomposing vegetation can be dislodged and the trapped hydrogen sulfide can be released with the aid of the plow or the jetting apparatus. The disturbed sediment is expected to be sufficiently free of hydrogen sulfide to avoid a serious release following dredging.

The sizing of the system components and the proper plowing (or jetting) technique would be based on empirical testing. Plowing (or jetting) operations would be conducted prior to dredging, and correlated with the results of hydrogen sulfide monitoring. A successful outcome would be judged in the same manner as for the cutter head sweeps

The principal advantage of the system is similar to that of the cutter head sweeps in dispersing concentrations of subsea pockets of hydrogen sulfide prior to dredging. However, the concern

is that the occurrence of pockets of decomposing vegetation is random and that the plowing (or jetting) pattern may not intersect them, resulting in no benefit. In that regard, the systematic sweeping of the cutter head provides a significant advantage. Furthermore, the ability to plow deeply into sediments or obtain substantial release of hydrogen sulfide by deep jetting needs to be validated.

The pros of plowing are that it is a continuous process and probably more economical over longer distances. The cons are that it is more difficult to maneuver and position in tight channels and it will likely require a larger tow vessel than is currently available to the Port unless a small plow and many more passes are substituted.

The pros of jetting are that it can be more easily positioned in the channel and adjacent to structures and can probably be conducted to greater sediment depths in a single pass than plowing. The cons are that it is probably slower than plowing, will require a bigger vessel and crew, and will have a smaller weather window in which to operate.

An option to **consider** is combining the above into a jet-assisted plow operation, and to limit the plowing and/or jetting to periods of time immediately after storms that typically bring detritus to the entrance channel, or when the mature kelp beds offshore start breaking up.

The upfront cost consists of equipment purchase and installation on a suitable workboat. The Dauntless is assumed to be adequate, in which case the cost allowance is estimated to be \$163,000. The recurring cost is the incremental cost upon the current dredge operation for Dauntless to perform the plowing (or jetting) function for (an assumed) 26 days in addition to her other duties (and assumes there is sufficient "standby" time in her current schedule for this to occur). This cost is very approximately \$148,000 per year.

4.1.6 Upcoast Sand Trap

<u>Concept:</u> Restore Upcoast Sand Trap and Continue Dredging of Sand Trap (See Figure 14)

The restoration of the Upcoast Sand Trap and subsequent single phase maintenance dredging was studied by the Corps of Engineers (most recently) in their 1992 Reconnaissance Report. This modification would use a hopper or clamshell dredge at the beginning of each dredge season to dredge an excavation roughly 2000 feet long between the 15 foot and 25 foot (MLLW) contours just offshore of the harbor entrance (see Figure 14). Annually about 200,000 cubic yards of sand would be removed from the trap and disposed of one mile to the east in an area between the 15 foot and 20 foot contours near Corcoran Lagoon. The disposal site is expected to be dispersive and close enough to shore to keep sand in the littoral system though it is not certain that the recreational beach between the east jetty and Blackpoint will see any immediate benefit. It is expected that the amount of sand removed from the amount of sand currently dredged from the entrance channel itself by the Port.

The benefits and costs analysis provided by the Corps for this alternative did not result in a favorable recommendation for Federal participation in the project. The benefits attributed to improved navigation (through lower wave height) and reduced entrance channel dredging by the Port (through offshore trapping) do not offset the cost of the offshore trap operation. Furthermore, the alternative is based on an offshore disposal operation at a dispersive site that lies within the Monterey Bay National Marine Sanctuary. The costs would be considerably greater if the site could not be permitted, or if sand placement on the east beach is required, necessitating double handling of the material. And should the matter of hydrogen sulfide control become an issue during dredging of the offshore sand trap or the Port's continued

maintenance dredging of the entrance, the costs would increase further still, as the issue was not addressed in the Corp's alternative analysis.

However, the greatest shortcoming is that the Upcoast Sand Trap with disposal at the dispersive offshore site does not provide assurance that the east beaches will be nourished to the extent deemed necessary by the Coastal Commission to provide the desired public recreational benefit and protection to the coastal bluff. Furthermore, the beach provides protection for important public infrastructure – East Cliff Drive and a wastewater force main, water lines, and electric lines within its right of way.

The upfront cost consists of contract dredging of the Upcoast Sand Trap at the start of the dredging season. The recurring cost consists of the same at the beginning of each successive season. The cost allowance per dredging season is estimated to be \$4,584,000, with dredge mobilization representing a substantial portion of the cost. Savings to the Port through a reduction of annual entrance channel dredging are difficult to estimate, but given an average Port dredging quantity of 250,000 cubic yards and assuming that roughly 350,000 cubic yards of sandy material bypasses the entrance, the Port is still likely to trap (and dredge) over 100,000 cubic yards annually. This dredging requirement will bring the hydrogen sulfide and beach nourishment concerns along with it, and a proportional share of the current dredging costs that are reflected in the above estimate.

4.1.7 Extend Jetties

Concept: Extend Jetties to Reduce Entrance Channel Maintenance Need

The extension of the entrance jetties as a means of reducing the maintenance dredging within the entrance channel conducted by the Port was also studied by the Corps. The theory of operation is that the extended jetties, while not eliminating the requirement for maintenance dredging, would increase the depth over the shoal that forms at the mouth of the harbor and result in a decreased need for dredging within the entrance channel (i.e. more material would be permitted to bypass the entrance naturally).

The Corp's investigation did not include a benefits and costs analysis of this alternative since the apparent cost of the jetty extensions so overwhelmed the benefits that the Corps removed the alternative from further consideration. In addition, the Port's maintenance dredging of the entrance probably is not eliminated entirely and the matter of hydrogen sulfide and beach nourishment concerns could still be an issue.

Given the prior dismissal of this plan, and recognizing that technical studies well beyond the scope of this study would be necessary to provide even a conceptual design for the jetty extensions, a cost estimate has not been generated. However, based on prior experience in similar coastal settings, the initial construction cost, assuming 500 feet of new jetty extension, is expected to be well over \$10 million. It should be emphasized, however, that even if this option shows potential promise from a performance standpoint, the issues associated with permitting and building permanent structures in the Marine Sanctuary, without the benefit of eliminating the ongoing dredging, would overwhelm any performance benefits that could be gained.

4.1.8 Offshore Pipeline

<u>Concept:</u> Provide Offshore Disposal via Permanently Anchored Pipeline with Multiple Outlets (See Figures 15 & 16)

The conversion to offshore disposal via a permanently anchored pipeline would allow permanent offshore disposal, thereby controlling the hydrogen sulfide odor problem. The

modification consists of a permanently buried pipeline in the dry zone of the beach that turns seaward in the vicinity of the 6th (or 7th) Avenue and proceeds to daylight on a trestle out over the surf zone to a depth of approximately 15 ft MLLW (see Figures 15 & 16). The pipeline is anchored to the trestle above the surf, which is preferable to shallow burial in the surf zone because the mobility of the sandy bottom exposes the pipeline to both physical damage and plugging. The distribution pipe on the trestle would be outfitted with a number of submerged outlet pipes to discharge slurry at various depths depending on beach nourishment requirements. The outlets would be designed (and selected by the dredge operator) to maximize dredged material disposal as high on the beach as practical while minimizing the release of hydrogen sulfide, and the need to re-handle the material with dozers to build dry beach. But since the method facilitates offshore disposal to control the hydrogen sulfide odor problem, more dredged material will likely use the offshore method, with less material placed on the dry beach, thus increasing the need for rehandling the material with dozers.

In any case, the outlets are all located within the permitted disposal area boundary to facilitate permitting of the trestle, and although the trestle may receive careful scrutiny by the Coastal Commission, any adverse impacts on beach users should be offset by a reduction in the objectionable hydrogen sulfide releases and those dozer operations on the beach that are related to pipeline outlet manipulation.

The upfront costs consist of trestle and pipeline construction. Construction through the surf zone is particularly challenging and costly because a temporary construction trestle will likely be needed to place the pipeline supports. The cost allowance is estimated to be \$1,692,000. The recurring cost is the incremental cost upon the current dredge operation to operate and maintain the trestle and multiport pipeline which may be offset by potential saving due to reduced dozer operation. This cost has not been estimated but should very approximately be a wash with current costs (reduced pipeline manipulation costs offset by increased beach material handling costs).

4.1.9 Dry-Zone Disposal Diffusers

<u>Concept:</u> Provide Dry-Zone Disposal via Permanently Installed Pipeline with Multiple Discharge Diffusers (see Figures 17 & 18).

The conversion to dry-zone disposal via a permanently installed pipeline would become possible by the effective control of the hydrogen sulfide releases. The modification consists of a permanently buried pipeline in the dry zone of the beach with multiple outlet diffusers located between the 5th Ave and 7th Ave (see Figures 17 & 18). The outlet diffusers will, of necessity, be exposed on the dry beach, but they will be designed (and selected by the dredge operator) to maximize beach profile build up using the settling characteristics of the dredged material to form a delta deposit around the diffuser. As the deposit builds around one diffuser and overlays the preceding, preparations can be made to activate the subsequent diffuser. Further re-handling of the beach material will largely be left to natural forces as the material will be discharged as high on the beach as practical. Re-handling or grooming of the beach deposit should only be required on special occasions.

This modification is intended to be provided in conjunction with any of the preceding modifications that reduce the release of hydrogen sulfide sufficiently to permit abandonment of the offshore and surf-line disposal methods.

The upfront cost consists of construction of the outlet diffusers on the existing burred pipeline. The cost allowance to fabricate and install 8 diffusers is estimated to be approximately \$240,000. The recurring cost is the incremental cost upon the current dredging operation to operate and maintain the outlet diffusers. These recurring costs have not been estimated as they are likely to be a cost saving due to the reduction in dozer operation made possible by the associated Hydrogen Sulfide control method with which the dry beach disposal is linked. The amount of savings can be better estimated once a preliminary diffuser design is developed.

4.2 Evaluation of the Potential Modifications

A summary of the Potential Modifications is presented on Table 4.

An evaluation of the potential modifications in which they are scored as superior (1 to 5) or inferior (-1 to -5) relative to the current practice (0 implies no change) for the eight comparison criteria is presented on Table 5. The highest score represents the best potential improvement; a negative score suggests that the Port is better served by the current practice than it would be by the potential modification.

The evaluation indicates that the degassing eductor on the dredge with the hydrogen sulfide scrubber offers the best potential improvement in performance. The upcoast sand trap and the jetty extension received a negative score and further consideration of these modifications appear unwarranted.

In deciding whether to proceed with the testing of the highest ranked (or other) potential modification, the Port District should proceed with the appropriate investigations to help ensure a successful outcome.

If a solution is found to permanently control the hydrogen sulfide problem, then the Port may consider the installation of the permanent dry beach disposal diffuser system to take full advantage of the odor control improvement, and address the tractor operation issue. This way forward should not only allow the Port to improve the efficiency of its entrance channel dredging operation, but enhance its ability to nourish the east beach and satisfy objectives for public access and protection of East Cliff Drive and other essential public infrastructure within its right of way.

				М	DIFICATION				
	1. Seawater Spray System	2. Poor Boy Degasser	3A. Degassing Eductor	3B. Degassing Booster Pump		5. Pre- Dredge Plowing or Jetting	6. Upcoast Sand Trap	7. Extend Jetties	8. Offshore Disposal Pipeline
Туре	ABC ABC ABC ABC ABC ABC ABC								AB
Schematic Figure	9	10	11	11	12	13	14	-	15, 16
Pros			Reduces H ₂ S re Increases dry ze Reduces tractor		Reduces channel dredging	Reduces H ₂ S release; Increases dry zone dispersal; Reduces tractor operations	Reduces H ₂ S release		
Cons / Uncertainties			H ₂ S trapping efficacy			H₂S dispersal efficacy	Beach nourishment efficacy; H_2S release reduction; Permittability	Beach nourishment efficacy; Permittability; Dredging still needed	Beach nourishment efficacy; Aesthetics; Permittability
Upfront costs ⁽¹⁾ (\$1,000's)	\$137 \$327 \$245			\$490	\$41	\$163	\$4,584 (See 3)	>\$10,000	\$1,692
Annual recurring cost ⁽²⁾ (\$1,000's)	\$110	\$185	\$185	\$203	\$260	\$148	\$4,584 (See 3)	(See 4)	(See 5)

Table 4: Summary of Potential Modifications to Existing Practices

1) Very preliminary estimate of cost in 2011 dollars. Soft costs (environmental, permitting, engineering, contract administration) not included

2) Very preliminary estimate of net increment to current channel maintenance dredging program for annual cost of conducting modified operation, includes potential savings allowance on account of reduced dredging volume or beach dozer operation, in 2011 dollars.

3) Assumes contract dredge for initial (and annual) dredging of offshore trap, and reduced volume of Port's annual channel dredging volume.

4) Costs not estimated. Modification requires further study to prepare cost estimate.

5) Costs expected to be small incremental change.

		MODIFICATION									
		1. Seawater Spray System	2. Poor Boy Degasser	3A. Degassing Eductor	3B. Degassing Booster Pump		5. Pre- Dredge Plowing or Jetting	6. Upcoast Sand Trap	7. Extend Jetties	8. Offshore Disposal Pipeline	
	Increase days of entrance channel navigation	+2	+4	+4	+4	+2	+2	+4	+4	+2	
	Increase nourishment of down coast beaches		+4	+4	+4	+3	+3	-4	-2	+2	
	Decrease dozer operation on beaches	+3	+4	+4	+4	+3	+3	+2	+2	+2	
CRITERIA	Decrease hydrogen sulfide releases	+2	+4	+4	+4	+3	+2	+2	+2	+3	
	Decrease impact on Monterey Bay Habitat	+3	+4	+4	+4	+3	+3	-5	-3	-1	
	Decrease cost maintenance dredging	-2	-2	-2	-3	-3	-2	-5	0	0	
	Upfront costs/risks	-2	-3	-2	-3	-1	-2	-5	-5	-5	
	Enhance permit ability	+1	-2	+5	+1	+3	+3	-3	-5	1	
	TOTAL	+10	+13	+21	+15	+13	+12	-14	-7	+4	

Table 5: Evaluation of Potential Modifications to Existing Practices

Expected performance relative to current practice

SuperiorNo ChangeInferior+50-5

MOFFATT & NICHOL

5. SUMMARY & RECOMMENDATIONS

The current dredging and bypassing operations at Santa Cruz Harbor fulfill two important objectives:

- Providing **safe harbor** and **navigation** to boaters; maintaining access to the harbor during winter months provides continued use of the harbor as a "harbor of refuge." This provides year round, useable and safe access to Monterey Bay for recreational, commercial, and marine rescue service purposes.
- Providing **recreational** uses by continuing the alongshore transport of sand meant for beaches downcoast of the harbor entrance (Twin Lakes Beach). Beach nourishment also facilitates beach recovery from seasonal erosion and storm damage.

A review of current dredging/disposal practices was carried out by the Moffatt Nichol project team for the Santa Cruz Port District at the request of the California Coastal Commission. Present practices involve dredging sediment from the entrance and reuse of these coarser grained sediments for beach replenishment downcoast on the harbor beach and the Twin Lakes State Beach. Air emissions of hydrogen sulfides from the beach replenishment operation have been a particular challenge for the Port District. Strict emission limitations imposed by the Monterey Bay Unified Air Pollution Control District have significantly influenced operational practices and costs for by-pass sediment dredging at the harbor entrance. Smaller volumes of finer sediment from the upper harbor have been disposed of in the surf zone east of the harbor jetty as previous studies and a recent study by the United States Geological Survey (Storlazzi et al., 2011) have established that these fine sediments do not accumulate locally on the shoreline and/or inner shelf but are effectively moved offshore. Dredging operations are guided by the Operations Manual, Santa Cruz Harbor Dredging Program (SC Port District, 2010).

The dredging and bypassing methods employed by the Santa Cruz Harbor District are comparable to practices at other harbors. Practices implemented at Santa Cruz Harbor over the past several years with regulatory approvals have met all of the Harbor's criteria including maintenance of a year-round safe passage for vessels, provide necessary beach nourishment, meet strict hydrogen sulfide air emission requirements, and maximize and preserve coastal access and marine resources. Of particular interest to regulatory agencies are the impacts that the dredging and disposal operations could have on recreational users on the beach and in the water. During dredging and disposal operations, the beach remains open to the public. Beach nourishment operations are carried out November through April with minimal perceived impacts to public access, since the beach is less frequently used during these months due to inclement weather and/or wave conditions. Temporary, localized disruptions to full public use of the beach occur when the tractor is relocating the end of the discharge pipeline to abate odor issues. The pipeline configurations, both onshore and offshore, are well marked for safety purposes and do not inhibit access or use of the beach.

Nevertheless, hydrogen sulfide air emission practices have been costly to implement and have significantly affected the efficiency of dredging operations by reducing daily production rates. Eight potential modifications to current practices have been identified and considered in this present study. If the ongoing issues associated with nuisance odors and public perception of the District's practices continues, the District may want to explore implementation of one or more of the high-ranking potential modifications. The degasser options, especially the on-dredge eductor, shows promise and should be explored further with vendors of such systems. As demonstration projects, the cutter-head and plowing/jetting options could also be considered if the eductor type degassing system does not perform well.

Initial recommendations to evaluate the potential for success for any of the modifications include the following:

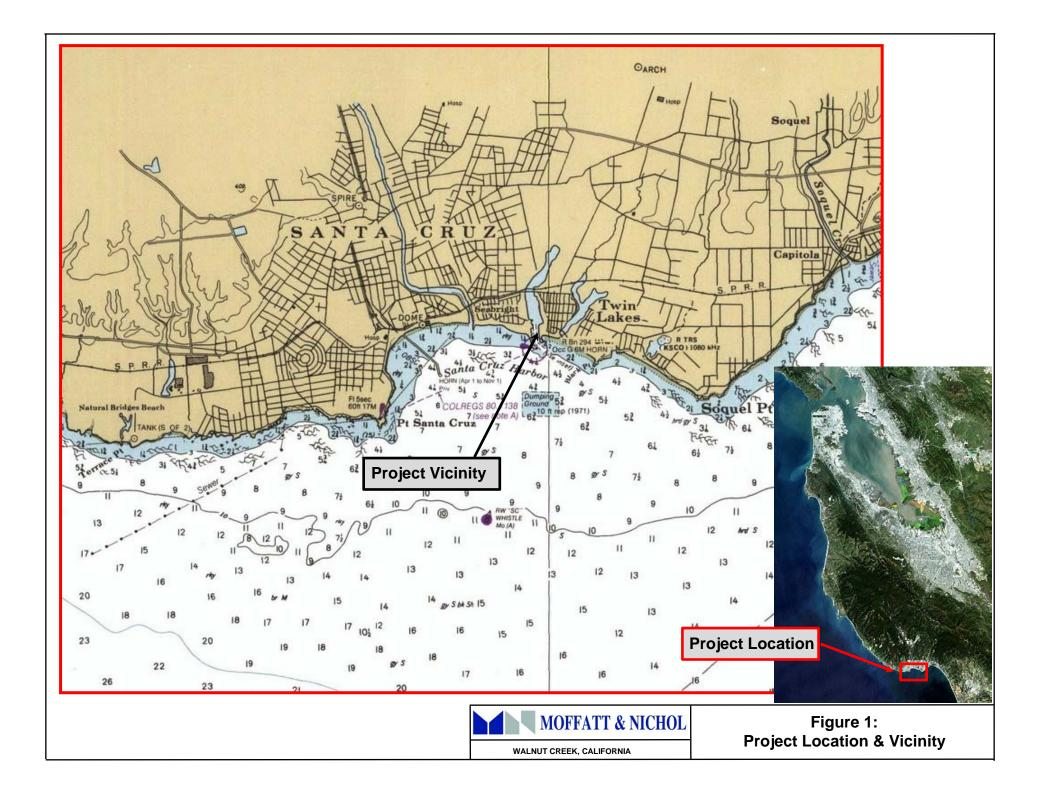
- Add coring and sulfide analyses to the sediment sampling and testing program in the entrance and upcoast sediment trap areas to determine the amount and distribution of sulfides present, to better analyze and develop potential operational modifications.
- Quantify kinetics of sulfide reactions with seawater and conduct simple laboratory and field tests of seawater scrubbing to minimize hydrogen sulfide releases.
- Gather additional observations about vegetation management, including exploring the possibility of periodic raking of the entrance bottom to remove large kelp or algae materials before burial and hydrogen sulfide formation.

6. REFERENCES

- 1. Moffatt & Nichol, 1978, <u>Santa Cruz Harbor Shoaling Study, Santa Cruz Harbor, California,</u> prepared for U.S. Army Corps Of Engineers, San Francisco District, June 1978
- Sandoval and Associates Consulting Services, 2008. <u>Santa Cruz Kelp Monitoring and</u> <u>Habitat Assessment Progress Report – Year 1</u>, prepared for Santa Cruz Port District, October 11, 2008.
- 3. Santa Cruz Port District, 2010, <u>Operations Manual, Santa Cruz Harbor Dredging Program</u>, Revised October 29, 2010.
- Sea Engineering and Moss Landing Marine Laboratories, 2008, <u>The Role of Mud in</u> <u>Regional Productivity and Species Diversity</u>, prepared for Santa Cruz Port District, January 2008.
- Storlazzi, C.D., Conaway, C.H., Presto, M.K., Logan, J.B., Cronin, Katherine, van Ormondt, Maarten, Lescinski, Jamie, Harden, E.L., Lacy, J.R., and Tonnon, P.K., 2011, <u>The Dynamics of Fine-Grain Sediment Dredged from Santa Cruz Harbor</u>, U.S. Geological Survey Open-File Report 2011-1045.
- Strelow Consulting, 2009, <u>Santa Cruz Harbor Dredge Management Plan</u>, prepared for Monterey Bay National Marine Sanctuary, prepared in association with the Santa Cruz Port District, March 2009.
- U. S. Department of Health and Human Services, Public Health Service, 2007. <u>Evaluation of Hydrogen Sulfide Migration at Twin Lakes Beach and Adjacent to the Santa Cruz Harbor, Santa Cruz County, California</u>, June 6, 2007.
- 8. USACE 1992, <u>Reconnaissance Report, Santa Cruz Harbor Shoaling, General Investigation</u> <u>Study</u>, U.S. Army Corps of Engineers, San Francisco District, May 1992.

Santa Cruz Harbor Dredging & Disposal Options Study (Phases 1 & 2)

FIGURES







Obliques by Kinnetic Laboratories



Figure 3: Twin Lakes Beach

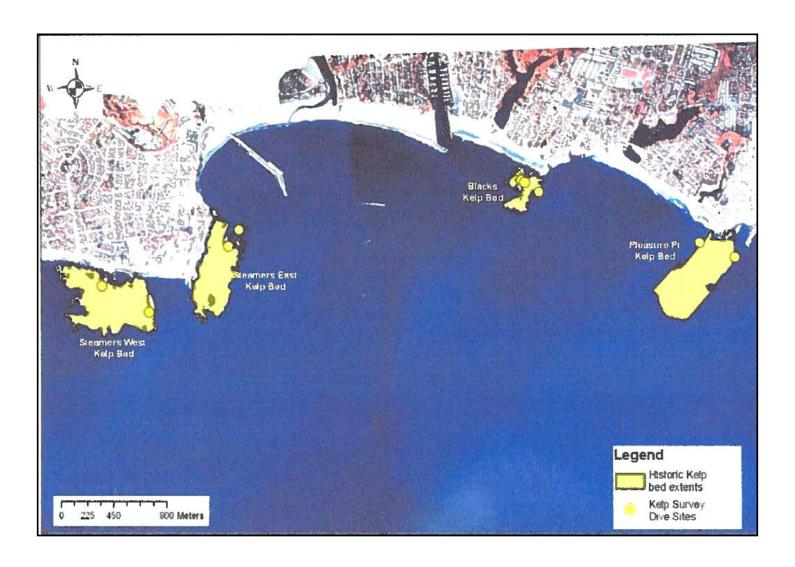




Figure 4. Location of Nearby Kelp Beds (Sandoval Assoc., 2011)






Figure 5: Dredging Operations at Santa Cruz Harbor





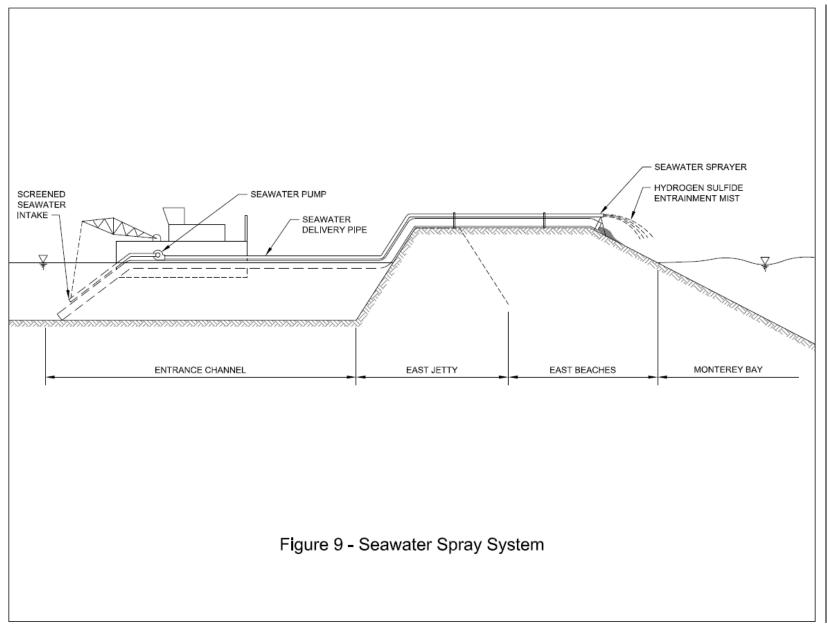


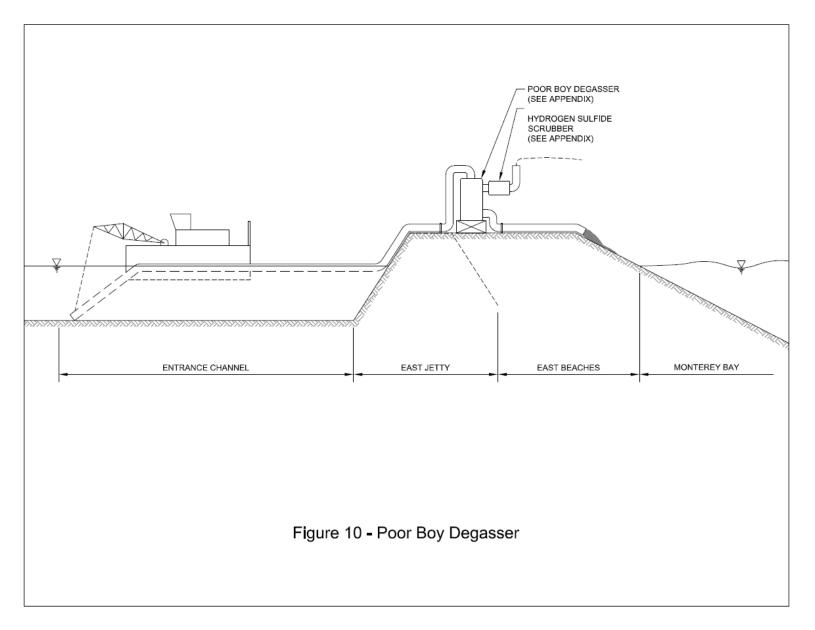
Obliques by Kinnetic Laboratories

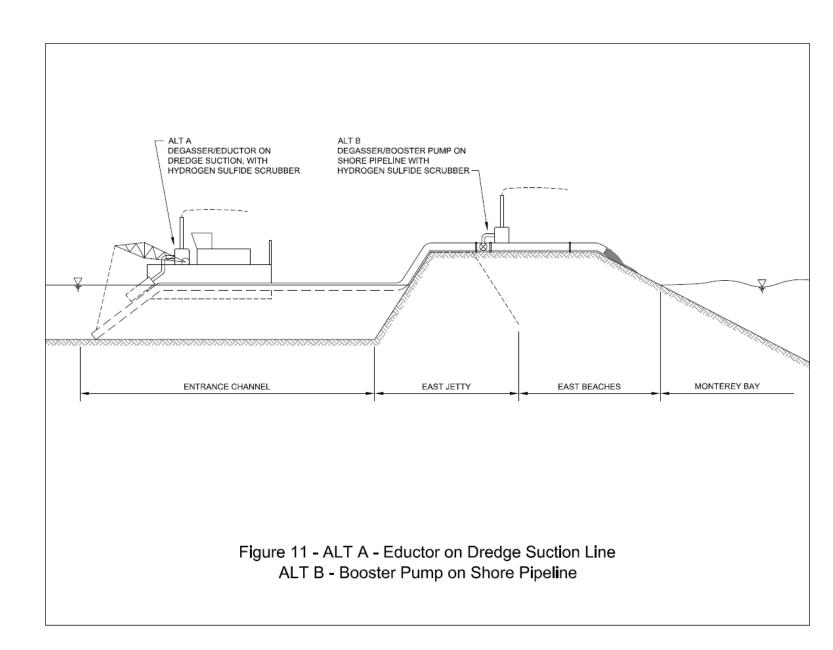


Figure 8: Sand Moved to Upper Beach via Dozers

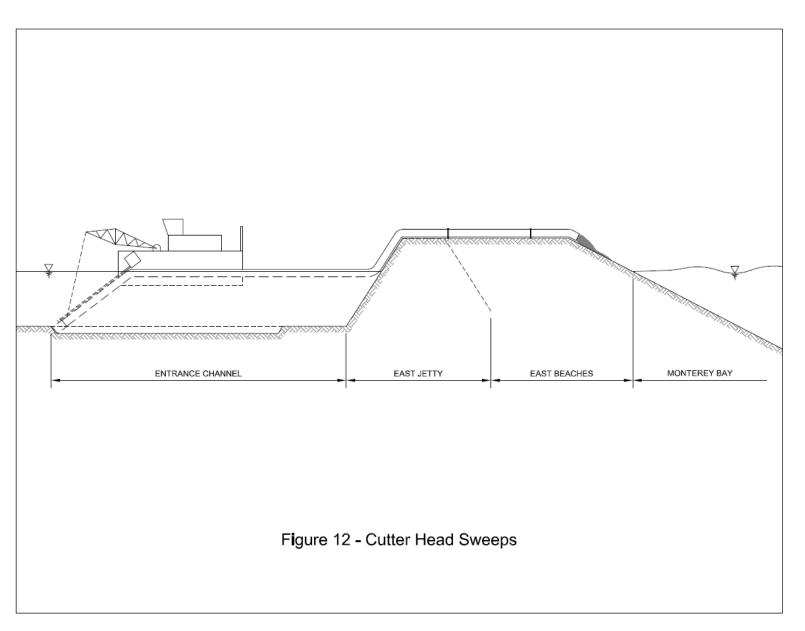




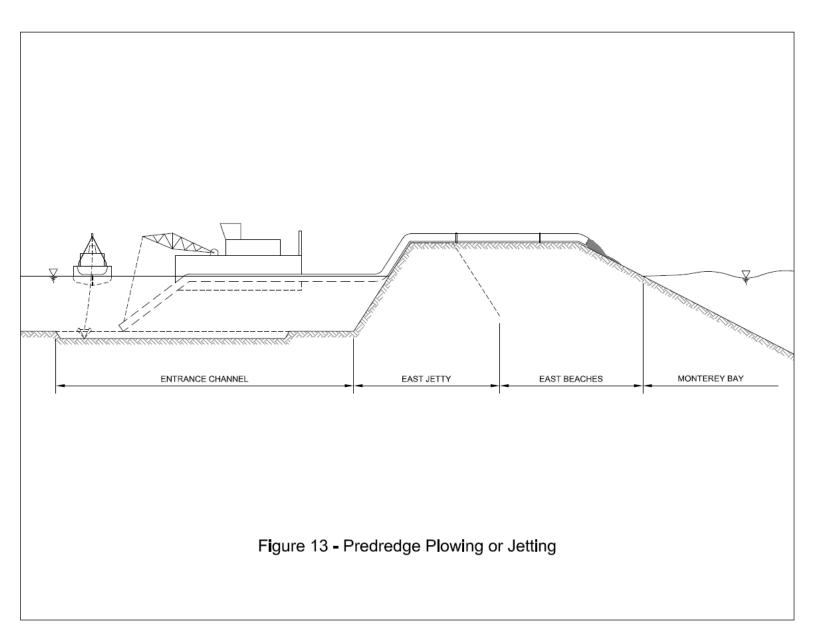


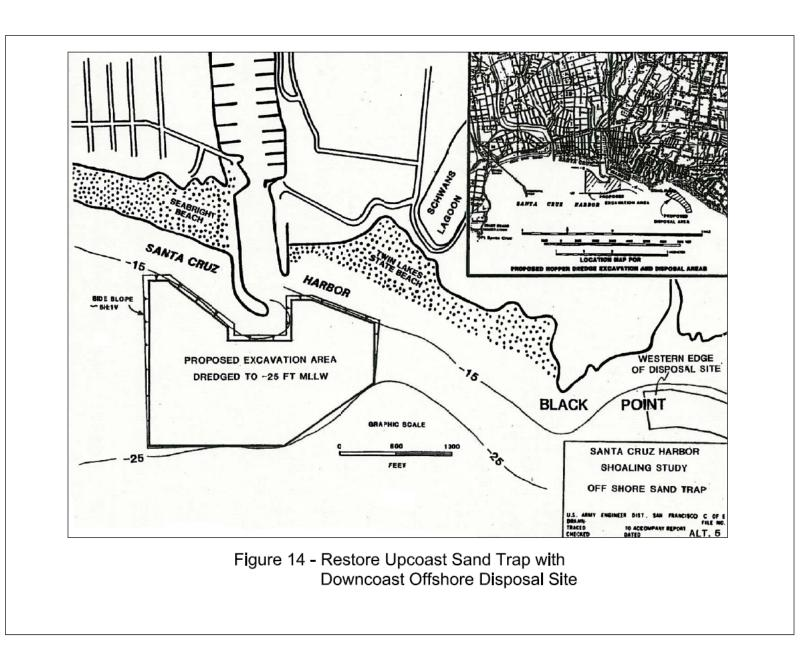


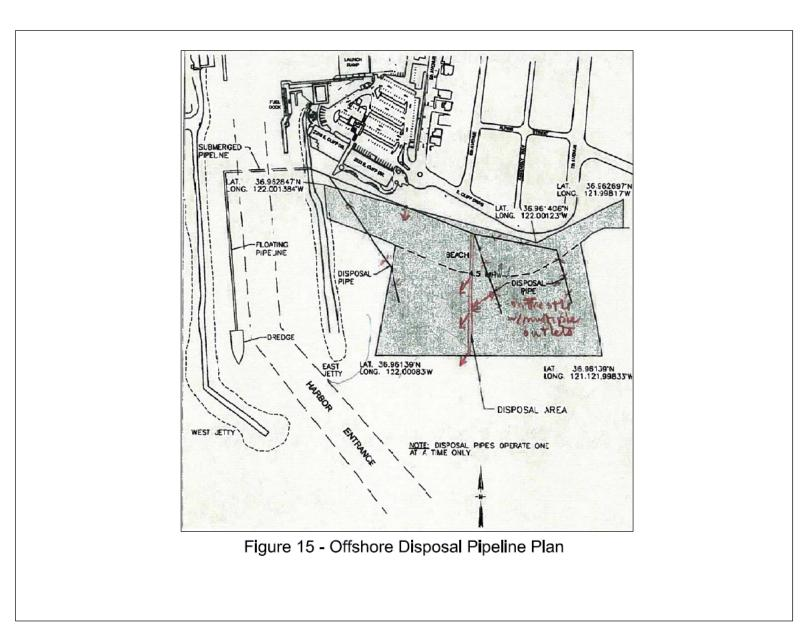




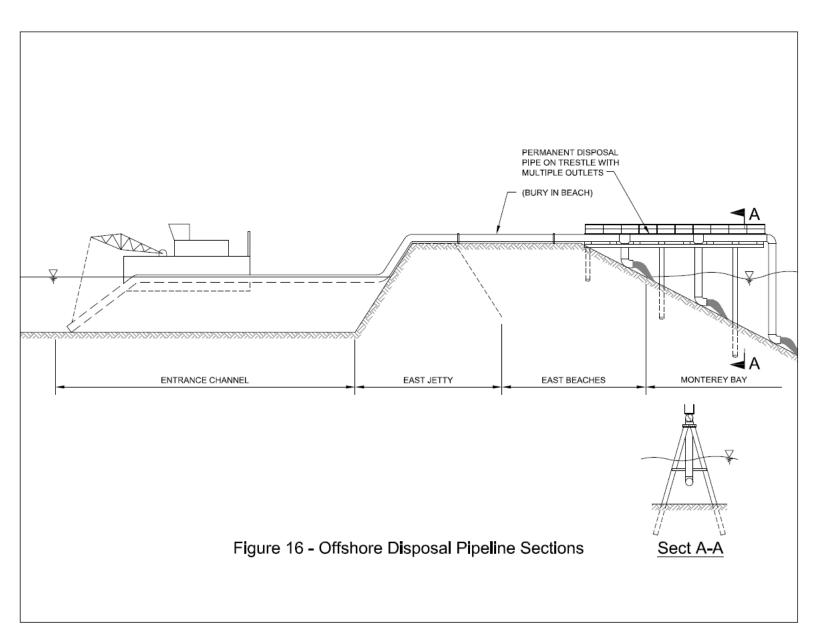


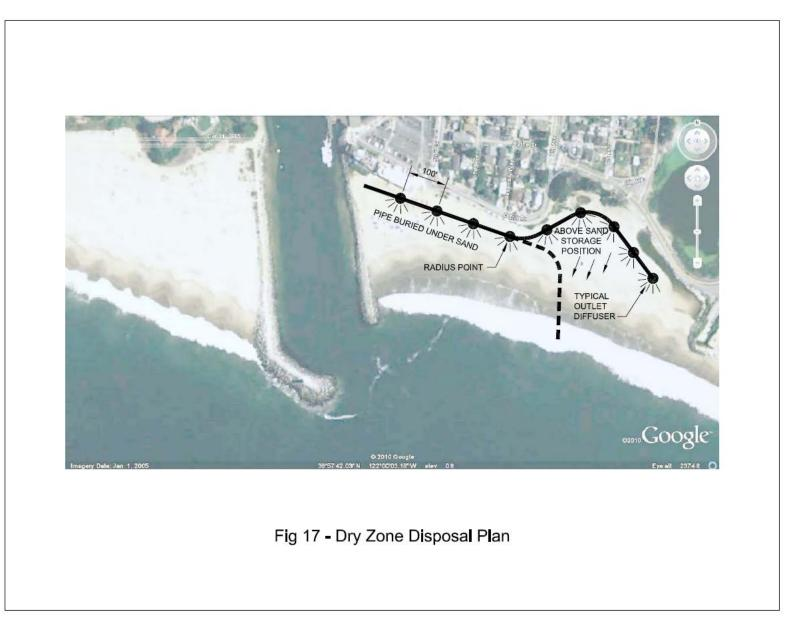


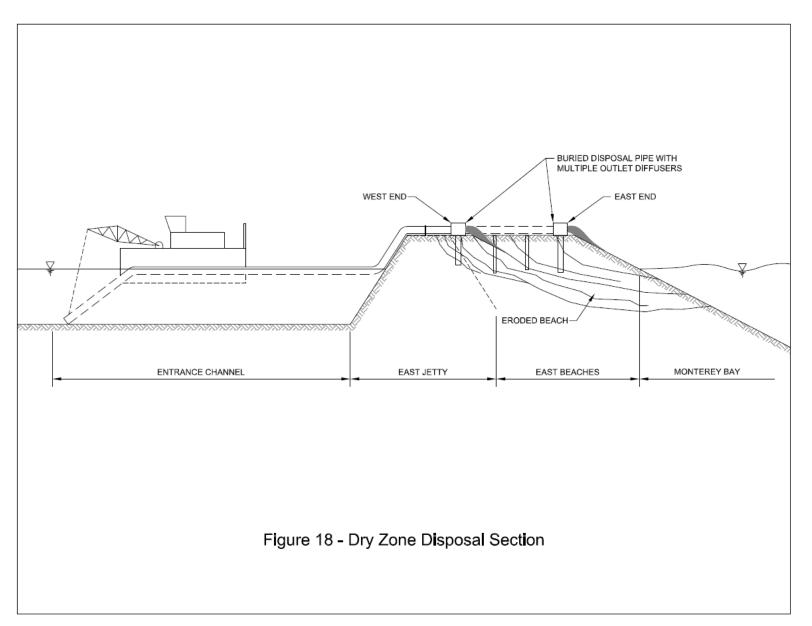












APPENDIX A

VEGETATION OBSERVATIONS AT SANTA CRUZ HARBOR (STORM OF MARCH 24-25, 2011)



APPENDIX C

VEGETATION OBSERVATIONS AT SANTA CRUZ HARBOR STORM OF MARCH 24-25, 2011

Kinnetic Laboratories, Inc.

Observations of vegetation in nearshore drift and deposited along the shoreline near and around Santa Cruz Harbor was performed on 24 March during the storm of 24-25 March 2011 (Figure 1). Obvious terrestrial wood debris was observed discharged at the mouth of the San Lorenzo River (Figure 2). The combination of storm and tidal surge caused erosion of newly placed sand east (downcoast) of the jetty (Figure 3) and deposited a mix of terrestrial and marine organic debris along the beach face (Figure 4). Giant kelp (*Macrocystis pyrifera*) fragments comprised a large percentage of the organic debris washed up on the beach downcoast of the harbor mouth (Figure 5).

A representative sample of organic debris was collected from material thrown by storm waves over the west jetty breakwater from the upcoast sand trap area (Figures 6 and 7). A subsample of material was taken from the sample and divided into major components (Figure 8). These components consisted surfgrass (Figure 9), red algae (Figure 10), brown algae (Figure 11), and terrestrial debris (Figure 12).

Two species of surfgrass, *Phyllospadix scouleri* (Scouler's surfgrass) and *P. torreyi* (Torrey's surfgrass), are commonly found along Santa Cruz County shorelines. *P. scouleri* has a thicker blade than *P. torreyi*. The subsample of surfgrass is likely to contain both species and comprised approximately 25 to 30% of the total debris mixture (Figure 9). Eelgrass, *Zostera marina*, is sometimes mistaken for surfgrass but no eelgrass was found in the collected debris. Eelgrass beds within Monterey Bay are limited to the estuarine environment of Elkhorn Slough and its entrance to the bay (CDFG, 2010). Both surfgrass (*Phyllospadix sp.*) and eelgrass (*Zostera sp.*) are prohibited species under California Ocean Sport Fishing Regulations (CDFG, 2011 and SIMoN, 2011) and may not be cut or disturbed.

Various red algae comprised approximately 25 to 30% of the total debris mixture (Figure 10). Various brown algae, though primarily *M. pyrifera*, comprised approximately 30% of the total debris mixture (Figure 11). Organic debris from terrestrial sources comprised approximately 5 to 10% of the total debris mixture with willow and oak leaves being the most common component of this fraction.

None of the surfgrass or algal species encountered during this survey are listed or proposed for listing as endangered or threatened under the Federal or California Endangered Species Acts. Nor are any listed as threatened species by the World Conservation Union (formerly the International Union for the Conservation of Nature) (SIMoN, 2011).

REFERENCES

- CDFG (California Department of Fish and Game), 2010. Status of the Fisheries Report an Update Through 2008. Report to the California Fish and Game Commission as directed by the Marine Life Management Act of 1998. Prepared by the California Department of Fish and Game Marine Region, August 2010. page 16-5.
- CDFG (California Department of Fish and Game), 2011. Ocean Sport Fishing Regulations Effective March 1, 2011 through February 28, 2012. page 56.
- SIMoN (Sanctuary Integrated Monitoring Network), 2011. Monterey Bay National Marine Sanctuary Special Status Species, www.sanctuarysimon.org/monterey/sections/specialSpecies/.



Figure 1. Storm of March 24-25, 2011



Figure 2. Vegetation Discharged Off the San Lorenzo River



Figure 3. Erosion of Newly Placed Sand at Beach East of Jetty, March 24, 2011.



Figure 4. Organic Debris Deposited at Downcoast Beach



Figure 5. Beached Organic Debris Downcoast of the Harbor Mouth with a Large Percentage of Giant Kelp



Figure 6. Representative Sample of Organic Debris Collected from Material Thrown Over the Breakwater by Storm Surge is Comprised of a Mixture of Marine Algal Fragments, Surfgrass, and Miscellaneous Terrestrial Plants.



Figure 7. Close-up Image of Representative Sample of Organic Debris.



Figure 8.Representative Sample of Organic Debris (left) and Subsample Divided into Distinct
Piles of the Main Components (right). The Larger Component Piles are Roughly
Proportional to Their Contribution of the Total Debris Mixture.



Figure 9. Surfgrass Component of Divided Organic Debris Subsample.



Figure 10. Red Algae Component of Divided Organic Debris Subsample.



Figure 11. Brown Algae, including Giant Kelp, Component of Divided Organic Debris Subsample.




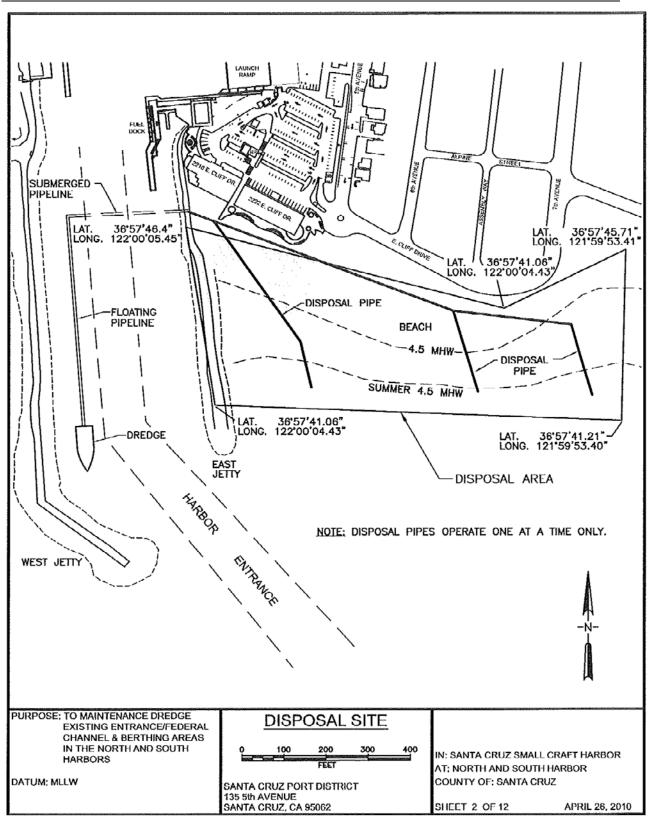
Figure 12. Terrestrial Component of Divided Organic Debris Subsample.


APPENDIX B

DREDGED MATERIAL DISPOSAL PIPELINE LAYOUT

(Santa Cruz Port District, 2010)









APPENDIX C

SURVEY OF OTHER HARBORS / MARINAS

Summary Sheets and Completed Survey Forms for Each Harbor/Marina



Morro Bay Harbor

Morro Bay, CA Owner: City of Morro Bay Website: <u>http://www.morro-bay.ca.us/index.aspx?nid=144</u>

Summary:

- Annual dredging of entrance channel;
- Dredge material discharged on beaches to the north and south, in surf zone;
- Dredge equipment used: hydraulic, hopper, clamshell.



Survey contact: Eric Endersby, Harbor Operations Manager, City of Morro Bay <u>EEndersby@morro-bay.ca.us</u>

l Morro Bay Harbor

Introduction

Eric Endersby 4-11-11 Via phone interview

This questionnaire is intended to describe the coastal processes, dredging demand, and dredging and disposal operation of your facility. Please fill out the questions below to the best of your ability and provide any additional details and information you feel is appropriate. Thank you for your time and information.

	Federal/Corps
(1) What is the marina's average volume of drea	dge material per episode? Federal/Corps ☐ 140,000 - 200,000 CY
□ <80,000 CY	□ 140,000 – 200,000 CY
80,000 - 140,000 CY -annual	X >200,000 CY periodiz, when do entire horbor
	entrie horbor 1 3-5 years (Full 2009-2010 K c) ARPA fun 5 years (Full dred 300 K c) ARPA fun wi Fed. ARPA fun wi Fed. ARPA fun
(2) What is the average frequency of dredge ep	visodes?
Annually rentrance channel +	3-5 years (Tull Ledged ok of ARPA tur
1-3 years Wave entrance	>5 years with the wit
Annually rentrance channel + 1-3 years "Wave entrance] 3-5 years [Full dred 300K c] ARPA funce (deepening outside entrance channel) (3) Is the entire marina dredged in one episode?	
(3) Is the entire marina dredged in one episode?	
JK No	Yes
If no, please explain:	
If no, please explain: <u>emprance channel sep. Frequency</u> <u>Needed than rest of herbor.</u>	
(4) Marina dredging is completed:	
Mechanically	Hydraulically
Type (e.g. Suction, Cutterhead, Clamshell, etc.)	bacannoted encarter (A15).
hooper drodge - splithull di	3) ps/ he ach to south Marco Str. ().
hyper aulie pipeline - beach t	o north.
Type (e.g. Suction, Cutterhead, Clamshell, etc.) hopper dredge - split hull disposal. be ach to south (Morro Strand); hyper aulie pipeline - beach to north (5) Additional Equipment used in the dredge and disposal operation: (check all that apply)	
Scow -	Crane
Crane	Booster Pump
Bulldozer	
Other -	

(6) Dredging duration is:

X <1 month-annual w/ hopper = <6 months X <3 months - when doing entire horbor = <9 months >9 months > 9 months (7) Maintenance Dredging Depth is: < 10 ft > 15 ft - "Wave improvement" area = -4/c entrace channel = -20' inner (after furn corner) = -14 < 12ft (8) Where is dredge material disposed of? Downstream beach - Surf Zone ile. Nother - " upcoust" beach place 2 Surf Zone mat 1 both mat 1 both to South of harbs North of harbs Mearshore waters Offshore waters (outside of littoral zone) (9) Are there organics present in the dredge material? X Yes No If Yes please provide percentage and/or sediment testing reports. - decayed Kelp. Have there ever been issues with odor during dredge operations? (10)X Yes - Periodically throughout (Oct-Feb). If Yes please describe <u>Surfer's</u> <u>Complained</u>. <u>Relatively</u> <u>Sparsely-used beaches</u> (housing only at northern end of beach discharge sites). Educated Surfer's on what <u>trand hu-nassing system</u>? Wes going on. No No No Yes If Yes please describe

(12) Wave conditions outside the marina annually range from: (Check min and max values)

(13) Has long-term erosion occurred in the vicinity of the marina? (e.g. downstream beach, downstream bluff, etc.)

No	on Ly Sea	. get sonal	effe	ets,									
	-		diment a	accumula	tion outs	ide of th	e marir	ia? (e.g	g. upst	ream	beach	3	
No					Locat	Yes tion:)oth	sid	25	of	Nar	Do	ſ
Is th	e littoral	transpor	t rate alo	ong the s	horeline l	known?							
No								<u></u>				****	
₋ongst Cross- Has	nore shore there be	Directio	on:	<u>b oth</u> Mixed	mprovem	fs/d		<u>tions</u> Unkna erosio	(P own	ossil Sec		$\frac{1}{2}$	ed tz
lo	na (suci		AT HOURS	siment, g			ans, eu	u.)?					
pleas	e descri												
feel th comr	nat there ments be	are any elow:	addition	al details	which ha	ave not t	been pr	ovided	above	e pleas	se fee		
	Is th ostrear No Is th No Wha congsh Cross- Has e mari o pleas feel th	Is there signi ostream jetty, e No Is the littoral No What is the c ongshore Cross-shore Has there be e marina (such o please descril feel that there	Is there significant senstream jetty, etc.) No Is the littoral transpor No What is the dominant ongshore Direction Cross-shore Has there been or are e marina (such as beac o please describe	Is there significant sediment a ostream jetty, etc.) No Is the littoral transport rate ald No What is the dominant direction ongshore Direction: Cross-shore Has there been or are there of marina (such as beach nourision please describe feel that there are any addition	Is the littoral transport rate along the slop No What is the dominant direction of littora ongshore Direction: <u>both</u> Cross-shore <u>littora</u> Mixed Has there been or are there ongoing ir e marina (such as beach nourishment, g o please describe	Is there significant sediment accumulation outs astream jetty, etc.) No Is the littoral transport rate along the shoreline I No Rate: What is the dominant direction of littoral transport congshore Direction: <u>both</u> way Cross-shore <u>Direction</u> : <u>both</u> way Cross-shore <u>Direction</u> Mixed	Is there significant sediment accumulation outside of the stream jetty, etc.) No Yes Location:	Is there significant sediment accumulation outside of the marinestream jetty, etc.) No Xerves Location: both Is the littoral transport rate along the shoreline known? No Yes Rate: What is the dominant direction of littoral transport in the vicinity Longshore Direction: both Ways/direct Cross-shore Mixed Has there been or are there ongoing improvements to address a marina (such as beach nourishment, groin fields, sea walls, etc o Yes please describe feel that there are any additional details which have not been pr	Is there significant sediment accumulation outside of the marina? (e.c. Is there significant sediment accumulation outside of the marina? (e.c. Is the littoral transport rate along the shoreline known? Is the littoral transport rate along the shoreline known? No Yes Rate: What is the dominant direction of littoral transport in the vicinity of the congshore Direction: Diff Direction: Diff Direction: Diff Direction: Diff Direction:	Is there significant sediment accumulation outside of the marina? (e.g. upst stream jetty, etc.) No Xey Yes Location: bth sides Is the littoral transport rate along the shoreline known? No Yes Rate: What is the dominant direction of littoral transport in the vicinity of the marin congshore Direction:	Is there significant sediment accumulation outside of the marina? (e.g. upstream istream jetty, etc.) No	Is there significant sediment accumulation outside of the marina? (e.g. upstream beach ostream jetty, etc.) No X Yes Location: <u>both sides of hav</u> Is the littoral transport rate along the shoreline known? No Yes Rate: What is the dominant direction of littoral transport in the vicinity of the marina? Congshore Direction: <u>both ways/directions (Possibly</u>) Cross-shore Mixed Unknown Has there been or are there ongoing improvements to address erosion in the vicinity of e marina (such as beach nourishment, groin fields, sea walls, etc.)? No Construction Description De	Is there significant sediment accumulation outside of the marina? (e.g. upstream beach, Is the littoral transport rate along the shoreline known? Is the littoral transport in the vicinity of the marina? Congshore Direction: <u>both ways/directions (Possibly the Seastors</u>) Cross-shore <u>Mixed</u> Unknown Has there been or are there ongoing improvements to address erosion in the vicinity of a marina (such as beach nourishment, groin fields, sea walls, etc.)? Is please describe

1

Santa Barbara Harbor

Santa Barbara, CA Owner: City of Santa Barbara Website: <u>http://www.santabarbaraca.gov/Government/Departments/Waterfront/index.htm</u>

Summary:

- Annual dredging of entrance channel;
- Dredge material discharged on downcoast beaches, in surf zone and occasionally on dry beach;
- Dredge equipment used: hydraulic.



Survey contact: Karl Trieberg, Waterfront Facilities Manager, City of Santa Barbara <u>KTrieberg@SantaBarbaraCA.gov</u>

IS	anta Barbara Harbon		Karl Trieberg 4-1-11
Thi dre of y	roduction is questionnaire is intended to describe the o edging and disposal operation of your facility your ability and provide any additional detail u for your time and information.	. Ple	ase fill out the questions below to the best
(1)	What is the marina's average volume of dre	edge	material per episode?
	<80,000 CY		140,000 – 200,000 CY
	80,000 – 140,000 CY	\boxtimes	>200,000 CY
(2)	What is the average frequency of dredge e	pisod	es?
\boxtimes	Annually		3-5 years
	1-3 years		>5 years
(3)	Is the entire marina dredged in one episode	ə?	
\boxtimes	No		Yes
lf no	o, please explain:		
	nta Barbara Harbor is dredged d fall.	d an	nually in two cycles, spring
(4)	Marina dredging is completed:		
	Mechanically	\boxtimes	Hydraulically
Тур	e (e.g. Suction, Cutterhead, Clamshell, etc.)		Cutterhead
(5)	Additional Equipment used in the dredge a	nd di	sposal operation: (check all that apply)
	Scow		Crane
\boxtimes	Crane		Booster Pump
\boxtimes	Bulldozer		Toyo Pump
\boxtimes	Other Excavator, barge, dredge tender, A	AWD	heavy lift

(6) Dredging	g duration is:					
1 mont	h		< 6 months			
🖂 <3 mont	ths		< 9 months			
			> 9 months			
(7) Maintena	ance Dredging Depth is:					
☐ < 10 ft			< 15 ft			
☐ < 12ft		\boxtimes	> 15 ft			
	s dredge material disposed of?	57	Downstream beach on beach.			
	bre waters					
	e waters (outside of littoral zone)		Other			
(9) Are there	e organics present in the dredge n	nateria	al?			
🗌 No		\boxtimes	Yes			
If Yes please	Very minor but some provide percentage and/or sedir	•	nd other marine detritus. esting reports.			
(10) Have	e there ever been issues with odor	r durin	g dredge operations?			
🗌 No		\boxtimes	Yes			
If Yes please describe Occasionally dredge picks up decomposing organic material that smells bad at discharge site.						
(11) Do you have a permanent sand by-passing system?						
🛛 No			Yes			
If Yes please	describe					
			······································			
(12) Wav	e conditions outside the marina ar	nnually	range from: (Check min and max values)			

⊠ 2 – 8 ft		8 – 14 ft
------------	--	-----------

.

ъ

	14 – 20 ft	□ >20 ft
(13	Has long-term erosion occurred in the v downstream bluff, etc.)	icinity of the marina? (e.g. downstream beach,
\boxtimes	No	Yes
		Location:
(14	 Is there significant sediment accumulati upstream jetty, etc.) 	on outside of the marina? (e.g. upstream beach,
\boxtimes	No	Yes
		Location:
(15	i) Is the littoral transport rate along the sh	preline known?
	No	⊠ Yes
		Rate: 320,000 c.y. per year
(16	6) What is the dominant direction of littoral	transport in the vicinity of the marina?
\boxtimes	Longshore Direction: West to east	
	LongshoreDirection:West to eastCross-shoreImage: Mixed	Unknown
⊠ □ (17	Cross-shore Mixed	Unknown
	Cross-shore Mixed) Has there been or are there ongoing im	Unknown
 (17 ⊠	Cross-shore Mixed) Has there been or are there ongoing im the marina (such as beach nourishment, groups)	Unknown provements to address erosion in the vicinity of bin fields, sea walls, etc.)?
 (17 ⊠	Cross-shore Mixed) Has there been or are there ongoing im the marina (such as beach nourishment, grown No	Unknown provements to address erosion in the vicinity of bin fields, sea walls, etc.)?
 (17 ⊠ If Ye	Cross-shore Mixed) Has there been or are there ongoing im the marina (such as beach nourishment, grown on the splease describe	Unknown provements to address erosion in the vicinity of bin fields, sea walls, etc.)?
 (17 ⊠ If Ye	Cross-shore Mixed) Has there been or are there ongoing im the marina (such as beach nourishment, grown on the splease describe	Unknown provements to address erosion in the vicinity of bin fields, sea walls, etc.)?
 (17 ⊠ If Ye	Cross-shore Mixed) Has there been or are there ongoing im the marina (such as beach nourishment, grown on the splease describe	Unknown provements to address erosion in the vicinity of bin fields, sea walls, etc.)?
 (17 ⊠ If Ye	Cross-shore Mixed) Has there been or are there ongoing im the marina (such as beach nourishment, grown on the splease describe	Unknown provements to address erosion in the vicinity of bin fields, sea walls, etc.)?


۵

Ventura Harbor

Ventura, CA Owner: Ventura Port District Website: <u>http://www.venturaharbor.com/index.html</u>

Summary:

- Annual dredging of entrance channel;
- Entrance channel dredge material discharged on downcoast beaches, in surf zone;
- Inner harbor fine-grain material disposed in vicinity of mouth of Santa Clara River when river is flowing;
- Dredge equipment used: hydraulic, hopper, clamshell.



Survey contact: Richard Parsons, Dredging Program Manager, Ventura Port District rwpdredging@hotmail.com

Ventura Harbor

Richard Parsons = 4/11/11 Ventura Port District Via phone interview

This questionnaire is intended to describe the coastal processes, dredging demand, and dredging and disposal operation of your facility. Please fill out the questions below to the best of your ability and provide any additional details and information you feel is appropriate. Thank you for your time and information.

(1) What is the marina's average volume of dredge material per episode? X <80,000 CY - Port District drede in -inner harbor ☐ 140,000 – 200,000 CY X >200,000 CY - Federal project (entrance channel + Sand trap to north) 80,000 - 140,000 CY (2) What is the average frequency of dredge episodes? Annually - Fed Proj. A 1-3 years - Port District inner harbor 3-5 years >5 years (3) Is the entire marina dredged in one episode? X No Yes Port District projects separate. If no, please explain: Duis ON (4) Marina dredging is completed: Sometimes Mechanically - Hopper, Clamshell Usually Mydraulically Type (e.g. Suction, Cutterhead, Clamshell, etc.) (5) Additional Equipment used in the dredge and disposal operation: (check all that apply) X scow (w/ clamshell op) Crane Crane **Booster Pump** Bulldozer Toyo Pump hydr. discharge pipes. no scoreens on Other

(6) Dredging duration is:

\swarrow <1 month $\sqrt{ar}ie5$ \swarrow <3 months $\sqrt{ar}ie5$	 < 6 months < 9 months > 9 months
(7) Maintenance Dredging Depth is:	
□ < 10 ft □ < 12ft	□ < 15 ft × > 15 ft - Fed proj = -20' to - 40' Inner herbor = -18'
 (8) Where is dredge material disposed of? Nearshore waters Offshore waters (outside of littoral zone) 	X Downstream beach X Other <u>K</u> X Other <u>X</u> X Other <u>X</u>
(9) Are there organics present in the dredge ma No / Not Significant If Yes please provide percentage and/or sedim (10) Have there ever been issues with odor d	from dredging
No No	Yes
If Yes please describe <u>odor</u> <u>de</u> <u>Complaints</u> from <u>public</u> – no <u>along</u> <u>beaches</u> /disch (11) Do you have a permanent sand by-pass	residences / Businesses residences / Businesses orge sites. ing system?
No	Yes
If Yes please describe	
(12) Wave conditions outside the marina ann	ually range from: (Check min and max values)
2-8ft -usually 14-20ft	□ 8-14ft X >20ft-Sometimes,

e e

* Inner harbor mat'l fine-grain - Port District places mat'l in Vicinity of mouth of Santa Clara River -only when river is flowing. (to south of horbor entrance)

- (13) Has long-term erosion occurred in the vicinity of the marina? (e.g. downstream beach, downstream bluff, etc.)
- No No

(14) Is there significant sediment accumulation outside of the marina? (e.g. upstream beach, upstream jetty, etc.)

No

(15) Is the littoral transport rate along the shoreline known?

No

X Yes Rate: <u>avg~600K cy/year</u>


(16) What is the dominant direction of littoral transport in the vicinity of the marina?

Ø	Longshore	Direction:	west	to	east	(~ north	to south)
	Cross-shore		Mixed			Unknown	J

(17) Has there been or are there ongoing improvements to address erosion in the vicinity of the marina (such as beach nourishment, groin fields, sea walls, etc.)?

🗌 No	Yes	
If Yes please describe	Surfer's Point (to north) -	
· beach	nourishment	5~

If you feel that there are any additional details which have not been provided above please feel free to comments below:




Channel Islands Harbor

Oxnard, CA Owner: County of Ventura Website: <u>http://www.channelislandsharbor.org/index.html</u>

Summary:

- Bi-annual (every two years) dredging of entrance channel and sand trap to north of harbor;
- Dredge material discharged on downcoast beaches, including beach downcoast of Port of Hueneme (i.e. bypass Port of Hueneme);
- Dredge equipment used: hydraulic.



Survey contact: Jack Peveler, Harbor Master, County of Ventura Jack.Peveler@ventura.org

J hannel Islands Harbor

Jack Peveler 4-15-11

£

This questionnaire is intended to describe the coastal processes, dredging demand, and dredging and disposal operation of your facility. Please fill out the questions below to the best of your ability and provide any additional details and information you feel is appropriate. Thank you for your time and information.

(1) '	What is the marina's average volume of dree	lge m	naterial per episode?
	<80,000 CY		140,000 – 200,000 CY
	80,000 – 140,000 CY		>200,000 CY (1,000,000 CY)
(2)	What is the average frequency of dredge ep	isode	s?
	Annually		3-5 years
	1-3 years (every two years)		>5 years
(3)	Is the entire marina dredged in one episode	?	
	No		Yes
lf no	o, please explain: The outer harbo	r sa	nd trap and channel entrance
(4)	Marina dredging is completed:		
(4)	Marina dredging is completed: Mechanically		xx Hydraulic suction cutterhead
	Mechanically		xx Hydraulic suction cutterhead
			xx Hydraulic suction cutterhead
Тур	Mechanically e (e.g. Suction, Cutterhead, Clamshell, etc.)		-
Тур	Mechanically		-
Тур	Mechanically e (e.g. Suction, Cutterhead, Clamshell, etc.)		-
Тур	Mechanically e (e.g. Suction, Cutterhead, Clamshell, etc.) Additional Equipment used in the dredge and Scow Crane		oosal operation: (check all that apply) Crane Booster Pump
Тур	Mechanically e (e.g. Suction, Cutterhead, Clamshell, etc.) Additional Equipment used in the dredge and Scow		oosal operation: (check all that apply) Crane

(6) Dredging duration is:	
1 month	6 months
<3 months XXX	9 months
	> 9 months
(7) Maintenance Dredging Depth is:	
□ < 10 ft	□ < 15 ft
□ < 12ft	> 15 ft 35' sand trap -20' entrance
	channel
(8) Where is dredge material disposed of?	Downstream beach XXX for downcoast area
Nearshore waters	Downstream beach XXX for downcoast area
Offshore waters (outside of littoral zone)	□ Other
(9) Are there organics present in the dredge ma	terial?
□ No XXX	Yes
If Yes please provide percentage and/or sedim	ent testing reports.
(10) Have there ever been issues with odor d	uring dredge operations?
No XXX	Yes
If Yes please describe	
	·····
(11) Do you have a permanent sand by-passi	ng system?
No XXX	Yes
If Yes please describe	
(12) Wave conditions outside the marina annu	ually range from: (Check min and max values)
2 - 8 ft XXX	□ 8 – 14 ft
□ 14 – 20 ft	□ >20 ft

1

•

□ No XXX	Yes Location:
(14) Is there significant sediment accumulati upstream jetty, etc.)	on outside of the marina? (e.g. upstream beach,
🗌 No	Yes XXX
	Location: Sand trap, north of entrance channel
(15) Is the littoral transport rate along the sho	oreline known?
 (16) What is the dominant direction of littoral □ Longshore Direction: North to south 	transport in the vicinity of the marina?
Cross-shore Mixed	Unknown
 (17) Has there been or are there ongoing im the marina (such as beach nourishment, group) No 	provements to address erosion in the vicinity of oin fields, sea walls, etc.)?
If Yes please describe The process wa	as developed as a down coast

Has long-term erosion occurred in the vicinity of the marina? (e.g. downstream beach,

` #

(13)

downstream bluff, etc.)

erosion control measure


If you feel that there are any additional details which have not been provided above please feel free to comments below:

Port of Hueneme

Port Hueneme, CA Owner: Oxnard Port District (and Navy) Website: <u>http://www.portofhueneme.org/home.php</u>

Summary:

- Naval/commercial harbor no recreational vessels;
- Very infrequent dredging (~every twenty years) because of offshore submarine canyon and upcoast Channel Islands Harbor dredging;
- Harbor dredge material disposed in Confined Aquatic Disposal (CAD) site within Port;
- CAD site dredge material disposed on downcoast beach.



Survey contact: Chris Birkelo, Director of Engineering, Port of Hueneme <u>cbirkelo@portofhueneme.org</u>

Hueneme

Chris Birketo 4/7/11 Via phone interview

۶.

This questionnaire is intended to describe the coastal processes, dredging demand, and dredging and disposal operation of your facility. Please fill out the questions below to the best of your ability and provide any additional details and information you feel is appropriate. Thank you for your time and information.

(1) What is the marina's average volume of dredge material per episode?

<80,000 CY		140,000 – 200,000 CY
80,000 – 140,000 CY		>200,000 CY
 (2) What is the average frequency of dredge epi Annually 1-3 years (3) Is the entire marina dredged in one episode? 	□ Æ	>200,000 CY is? - did 1 st mantenance 3-5 years dredge in >20 yrs >5 years - don't accrete in entrance channel because of nearby offshore submanne Canyon.
No		Yes Offshore submarine
If no, please explain:		Carryon,
(4) Marina dredging is completed:		
Mechanically		Hydraulically
Type (e.g. Suction, Cutterhead, Clamshell, etc.)		
(5) Additional Equipment used in the dredge and	d disj	posal operation: (check all that apply)
Scow		Crane
Crane		Booster Pump
Bulldozer		Toyo Pump
Other		

(6) Dredging duration is:

<1 month <3 months	 < 6 months < 9 months > 9 months
(7) Maintenance Dredging Depth is:	
 ☐ < 10 ft ☐ < 12ft 	□ < 15 ft □ > 15 ft
(8) Where is dredge material disposed of?	
Nearshore watersOffshore waters (outside of littoral zone)	Downstream beach
(9) Are there organics present in the dredge ma	aterial?
□ No	Yes
If Yes please provide percentage and/or sedir	nent testing reports.
(10) Have there ever been issues with odor of	during dredge operations?
\square No N/R	Yes
If Yes please describe	
(11) Do you have a permanent sand by-pass	sing system?
No No	Yes
If Yes please describe	
(12) Wave conditions outside the marina and	nually range from: (Check min and max values)
□ 2 – 8 ft	□ 8 – 14 ft

2 – 8 ft	8 – 14 ft
14 – 20 ft	>20 ft

, •**

(13)	Has long-term	erosion	occurred in	the vicinity	of the	marina?	(e.g.	downstream	beach,
dov	wnstream bluff,	etc.)							


(14) Is there significant sediment accuupstream jetty, etc.)	Location:
	umulation outside of the marine? (e.g. unstream beach
	unulation outside of the manna? (e.g. upstream beach,
🗌 No	🗋 Yes
	Location:
(15) Is the littoral transport rate along	the shoreline known?
No	🗌 Yes
	Rate:
(17) Has there been or are there ongo the marina (such as beach nourishm	oing improvements to address erosion in the vicinity of
□ No	
If Yes please describe	
If you feel that there are any additional d free to comments below:	details which have not been provided above please feel
	ronce
Channel Is. Hatbor Ad	hannel dredging -
Chinnel Is. Hatbor Ad they "bypass" Port	Hueneme by placing
Channel Is. Hat bor Act they "bypass" Port dredge meit 'I	Hueneme by placing - Hueneme by placing on beach south of P-Hig

Marina del Rey Harbor

Marina del Rey, CA Owner: Los Angeles County Website: <u>http://beaches.lacounty.gov/wps/portal/dbh/mdr/</u> and <u>http://www.visitmarinadelrey.com/about-the-marina</u>

Summary:

- Dredging of entrance channel every 3-5 years;
- Dredge material discharged on downcoast beaches, on dry beach, in nearshore, and offshore;
- Dredge equipment used: hydraulic, clamshell.



Survey contact: Cesar Espinosa, L.A. County Dept Beaches and Harbors <u>CEspinosa@bh.lacounty.gov</u>

Marina del Rey



This questionnaire is intended to describe the coastal processes, dredging demand, and dredging and disposal operation of your facility. Please fill out the questions below to the best of your ability and provide any additional details and information you feel is appropriate. Thank you for your time and information.

(1) What is the marina's average volume of dree	lge material per episode?			
<80,000 CY	X 140,000 – 200,000 CY			
□ 80,000 – 140,000 CY	>200,000 CY			
(2) What is the average frequency of dredge ep	isodes?			
Annually	X 3-5 years			
□ 1-3 years	>5 years			
(3) Is the entire marina dredged in one episode	?			
X No	Yes			
If no, please explain: Dredging of the Marina of	lepends on how much sediment is			
present at the entrance to the harbor, and availa	ble funds.			
(4) Marina dredging is completed:				
X Mechanically	X Hydraulically			
Type (e.g. Suction, Cutterhead, Clamshell, etc.)	Both methods have been used			
in Marina del Rey, Hydraulic and Clamshell.				
(5) Additional Equipment used in the dredge and disposal operation: (check all that apply)				
X Scow	X Crane			
X Crane	X Booster Pump			
X Bulldozer	🔲 Toyo Pump			
Other loaders, work and crew boats, and various trucks.				

(6) Dredging duration is:

.

C < 6 months

X <3 months		< 9 moi > 9 moi		
(7) Maintenance Dredging Depth is:				
 ☐ < 10 ft ☐ < 12ft 	□ x	< 15 ft > 15 ft		
(8) Where is dredge material disposed of?				
X Nearshore waters	x	Downstr	eam beach	
X Offshore waters (outside of littoral zone)	X	Other	Clean material is disposed at Dockweiler State Beach and nearshore. Contaminated material needs site that will take contaminated sediments. (POLB)	
(9) Are there organics present in the dredge ma	teria	l?		
X No		Yes		
If Yes please provide percentage and/or sediment testing reports.				
(10) Have there ever been issues with odor d	urinę	g dredge (operations?	
X No		Yes		
If Yes please describe		****		
(11) Do you have a permanent sand by-passi	ing s	ystem?		
X No		Yes		
If Yes please describe				
(12) Move conditions subjide the merice and	بالمر			
(12) Wave conditions outside the marina ann		•		
X $2 - 8$ ft		8 – 14 1	ft	

Х	2 – 8 ft		8 – 14 f

•


☐ 14 – 20 ft	□ >20 ft			
(13) Has long-term erosion occurred in the vidownstream bluff, etc.)	cinity of the marina? (e.g. downstream beach,			
X No	Yes			
	Location:			
 (14) Is there significant sediment accumulation upstream jetty, etc.) 	on outside of the marina? (e.g. upstream beach,			
□ No	X Yes			
	Location: Sand trap at N. Jetty			
(15) Is the littoral transport rate along the sho	reline known?			
X No	Yes			
	Rate:			
(16) What is the dominant direction of littoral transport in the vicinity of the marina?X Longshore Direction: North to South observed				
A Longshore Direction: North to South	observed			
Cross-shore Direction: North to Sour	Unknown			
Cross-shore Mixed	Unknown			
Cross-shore Mixed (17) Has there been or are there ongoing imp the marina (such as beach nourishment, gro X No	Unknown provements to address erosion in the vicinity of in fields, sea walls, etc.)?			
Cross-shore Mixed (17) Has there been or are there ongoing imp the marina (such as beach nourishment, gro	Unknown provements to address erosion in the vicinity of in fields, sea walls, etc.)?			
Cross-shore Mixed (17) Has there been or are there ongoing imp the marina (such as beach nourishment, gro X No	Unknown provements to address erosion in the vicinity of pin fields, sea walls, etc.)?			

King Harbor

Redondo Beach, CA Owner: City of Redondo Beach Website: <u>http://www.redondo.org/depts/hbt/harbor/default.asp</u>

Summary:

- Infrequent dredging;
- Dredge material discharged on downcoast beach, in surf zone;
- Dredge equipment used: hydraulic, clamshell.



Survey contact: James Allen, City of Redondo Beach

James Allen, City of Redondo Beach \$\$3/30/11 - Via telephone. Harbor ling

¢

This questionnaire is intended to describe the coastal processes, dredging demand, and dredging and disposal operation of your facility. Please fill out the questions below to the best of your ability and provide any additional details and information you feel is appropriate. Thank you for your time and information.

(1) What is the marina's average volume of dredge material per episode?

X	<80,000 CY		140,000 – 200,000 CY
	80,000 – 140,000 CY		>200,000 CY
(2)	What is the average frequency of dredge ep	bisode	es?
	Annually		3-5 years
	1-3 years	X	>5 years - last dredging in 2004
			× 1989.
(3)	Is the entire marina dredged in one episode	?	res and area on inside of breakwater
Ň	No Entrance Dasin - 10tt		Yes a list south end.
	1 Subscare the	e	una area on insta
lf no	o, please explain:	/	of breakwater
			Sediment comes over + thru
			porous preakwater)

(4) Marina dredging is completed:

🔀 Mechanic	ally Hydraulically
Type (e.g. Suc	tion, Cutterhead, Clamshell, etc.) have done both ways:
1) Mechanica	-onto scow-then barged to be ach of pumped on shore white pipeline all the way from hurbor to beach.
(5) Additional	Equipment used in the dredge and disposal operation: (check all that apply)
Scow	Crane
Crane	Booster Pump
Bulldozer	
Other	depends on occassion (see above)

(6) Dredging duration is:

	<1 month <3 months	X	< 6 months < 9 months
			> 9 months
(7)	Maintenance Dredging Depth is:		
	< 10 ft		< 15 ft
	< 12ft	Г П	< 15 ft > 15 ft
(8)	Where is dredge material disposed of? Nearshore waters Offshore waters (outside of littoral zone)	L X L	~ 150 yds* Downstream beach - South of pier Other (near residences)
X	Are there organics present in the dredge m No es please provide percentage and/or sedir		Yes Storm drain + Power plant
(10)	Have there ever been issues with odor	during	discharge - discharge - Very clean Water coming in Yes <u>discharge</u> - <u>Very</u> clean Water coming in <u>discharge</u> - <u>Very</u> clean <u>Water</u> coming in <u>in</u> <u>discharge</u> - <u>Very</u> clean <u>Water</u> coming in <u>in</u> <u>in</u> <u>in</u> <u>in</u> <u>in</u> <u>in</u> <u>in</u> <u>in</u> <u>in</u> <u>in</u> <u>in</u> <u>in</u> <u>in</u> <u>in</u> <u>in</u> <u>in</u> <u>in</u> <u>in</u> <u>in</u> <u>in</u> <u>in</u> <u>in</u> <u>in</u> <u>in</u> <u>in</u> <u>in</u> <u>in</u> <u>in</u> <u>in</u> <u>in</u> <u>in</u> <u>in</u> <u>in</u> <u>in</u> <u>in</u> <u>in</u> <u>in</u> <u>in</u> <u>in</u> <u>in</u> <u>in</u> <u>in</u> <u>in</u> <u>in</u> <u>in</u> <u>in</u> <u>in</u> <u>in</u> <u>in</u> <u>in</u> <u>in</u> <u>in</u> <u>in</u> <u>in</u> <u>in</u> <u>in</u> <u>in</u> <u>in</u> <u>in</u> <u>in</u> <u>in</u> <u>in</u> <u>in</u> <u>in</u> <u>in</u> <u>in</u> <u>in</u> <u>in</u> <u>in</u> <u>in</u> <u>in</u> <u>in</u> <u>in</u> <u>in</u> <u>in</u> <u>in</u> <u>in</u> <u>in</u> <u>in</u> <u>in</u> <u>in</u> <u>in</u> <u>in</u> <u>in</u> <u>in</u> <u>in</u> <u>in</u> <u>in</u> <u>in</u> <u>in</u> <u>in</u> <u>in</u> <u>in</u> <u>in</u> <u>in</u> <u>in</u> <u>in</u> <u>in</u> <u>in</u> <u>in</u> <u>in</u> <u>in</u> <u>in</u> <u>in</u> <u>in</u> <u>in</u> <u>in</u> <u>in</u> <u>in</u> <u>in</u> <u>in</u> <u>in</u> <u>in</u> <u>in</u> <u>in</u> <u>in</u> <u>in</u> <u>in</u> <u>in</u> <u>in</u> <u>in</u> <u>in</u> <u>in</u> <u>in</u> <u>in</u> <u>in</u> <u>in</u> <u>in</u> <u>in</u> <u>in</u> <u>in</u> <u>in</u> <u>in</u> <u>in</u> <u>in</u> <u>in</u> <u>in</u> <u>in</u> <u>in</u> <u>in</u> <u>in</u> <u>in</u> <u>in</u> <u>in</u> <u>in</u> <u>in</u> <u>in</u> <u>in</u> <u>in</u> <u>in</u> <u>in</u> <u>in</u> <u>in</u> <u>in</u> <u>in</u> <u>in</u> <u>in</u> <u>in</u> <u>in</u> <u>in</u> <u>in</u> <u>in</u> <u>in</u> <u>in</u> <u>in</u> <u>in</u> <u>in</u> <u>in</u> <u>in</u> <u>in</u> <u>in</u> <u>in</u> <u>in</u> <u>in</u> <u>in</u> <u>in</u> <u>in</u> <u>in</u> <u>in</u> <u>in</u> <u>in</u> <u>in</u> <u>in</u> <u>in</u> <u>in</u> <u>in</u> <u>in</u> <u>in</u> <u>in</u> <u>in</u> <u>in</u> <u>in</u> <u>in</u> <u>in</u> <u>in</u> <u>in</u> <u>in</u> <u>in</u> <u>in</u> <u>in</u> <u>in</u> <u>in</u> <u>in</u> <u>in</u> <u>in</u> <u>in</u> <u>in</u> <u>in</u> <u>in</u> <u>in</u> <u>in</u> <u>in</u> <u>in</u> <u>in</u> <u>in</u> <u>in</u> <u>in</u> <u>in</u> <u>in</u> <u>in</u> <u>in</u> <u>in</u> <u>in</u> <u>in</u> <u>in</u> <u>in</u> <u>in</u> <u>in</u> <u>in</u> <u>in</u> <u>in</u> <u>in</u> <u>in</u> <u>in</u> <u>in</u> <u>in</u> <u>in</u> <u>in</u> <u>in</u> <u>in</u> <u>in</u> <u>in</u> <u>in</u> <u>in</u> <u>in</u> <u>in</u> <u>in</u> <u>in</u> <u>in</u> <u>in</u> <u>in</u> <u>in</u> <u>in</u> <u>in</u> <u>in</u> <u>in</u> <u>in</u> <u>in</u> <u>in</u> <u>in</u> <u>in</u> <u>in</u> <u>in</u> <u>in</u> <u>in</u> <u>in</u> <u>in</u> <u>in</u> <u>in</u> <u>in</u> <u>in</u> <u>in</u> <u>in</u> <u>in</u> <u>in</u> <u>in</u> <u>in</u> <u>in</u> <u>in</u> <u>in</u> <u>in</u> <u>in</u> <u>in</u> <u>in</u> <u>in</u> <u>in</u> <u>in</u> <u>in</u> <u>in</u> <u>in</u> <u>in</u> <u>in</u> <u>in</u> <u>in</u> <u>in</u> <u>in</u> <u>in</u> <u>in</u> <u>in</u> <u>in</u> <u>in</u> <u>in</u> <u>in</u> <u>in</u> <u>in</u> <u>in</u> <u>i</u>
}		ar O	(<i>LM</i>),
(11)	Do you have a permanent sand by-pass	sing sy	vstem?
Ŕ	No		Yes
If Ye	es please describe		
(12)	Wave conditions outside the marina and $2 - 8$ ft	nually	range from: (Check min and max values)

* KG note: looks like >> 150 yds from Gogle Earth

Seasonal - pushes sand to erosional spot (~150 yds south of Pier)

- (13) Has long-term erosion occurred in the vicinity of the marina? (e.g. downstream beach, downstream bluff, etc.)
- No 🏹

X Yes Location: ~150 yels south of pier

(14) Is there significant sediment accumulation outside of the marina? (e.g. upstream beach, upstream jetty, etc.)


	No		Yes			
			Location: <u>UDStr</u>	2 CAPA	pouch +	
				S		
(15)	Is the littoral t	ransport rate along the sh	oreline known?			
Å	No 7		🗌 Yes			
(`	3		Rate:			
(16)	What is the d	ominant direction of littora	I transport in the vicinity	of the ma	irina? 🏷	
	Longshore	Direction:		<u>,</u> ,	Ø	
	Cross-shore	Mixed	X	Unknowr]	
(17) t		en or are there ongoing in as beach nourishment, g			n the vicinity of	
	No		Yes			
lf Ye	es please describ	are any additional details	south of e	rosion	n area	
		1 2 Dre	non-existent	44	he other ro	latively
		Λ	ew - 'deesn't	seem +	o be cloing a	inything
It yo free	u feel that there a to comments be	are any additional details low [.]	which have not been pro	ovided abo	ove please feel/	1 S
1100		- need	to deade	P (ACRIM SOT	<u>מ</u> י
ARA	BEALDYA MARAM	low: - need I try.	to dredg	In u	p fundi	ne
<u></u>		`		2.		\lor
<u></u>	<u> </u>					

Newport Harbor

Newport Beach, CA Owner: City of Newport Beach (and County of Orange for Newport Dunes Marina - Upper Newport Bay) Website: <u>http://www.newportbeachca.gov/index.aspx?page=148</u>

Summary:

- Infrequent dredging of entrance channel;
- Entrance channel dredge material disposed offshore;
- Dredge equipment used: clamshell.



Survey contact: Chris Miller, Harbor Resources Manager, City of Newport Beach <u>CMiller@city.newport-beach.ca.us</u>

Harbor ewport

Thris Miller City of Newport Beach 4/7/11 interview 1.2

This questionnaire is intended to describe the coastal processes, dredging demand, and dredging and disposal operation of your facility. Please fill out the questions below to the best of your ability and provide any additional details and information you feel is appropriate. Thank you for your time and information.

- (1) What is the marina's average volume of dredge material per episode?
- \times <80,000 CY 2003 (+3Kcy) \square 140,000 200,000 CY \times 80,000 - 140,000 CY-1981: (~82 Kcy) \square >200,000 CY
- (2) What is the average frequency of dredge episodes?
- □ Annually □ 1-3 years □ 1-3
- (3) Is the entire marina dredged in one episode?

X	No [Yes				
If no, please explain: <u>Corps-entrance channel of lower bail</u> <u>Fed channel #</u> <u>Corps-Upper Day = separate proj</u> * <u>City / homeowners under docksy- RGP 54 permits</u> (+ypizally 500-600 ey)							
	(-+ypi	Zal	11y 500-600 ey)				
	Marina dredging is completed:						
X	De Mechanically X-Corps dredging De Hydraulically= local/under docks						
Type (e.g. Suction, Cutterhead, Clamshell, etc.) & Corps dredging = Clamshell of then bargetscon to LA-3 offshore. disposel.							
(5)	(5) Additional Equipment used in the dredge and disposal operation: (check all that apply)						
\mathbf{A}	Scow [Crane				
	Crane [Booster Pump				
	Bulldozer [Toyo Pump				
	Other						

(6) Dredging duration is:

1 month	☐ < 6 months
S months	Second
	> 9 months
(7) Maintenance Dredging Depth is:	
□ < 10 ft	X < 15ft - other channels. X > 15ft - main channel
□ < 12ft	X > 15ft - Main Channel
(8) Where is dredge material disposed of?	
Nearshore waters	Downstream beach
Offshore waters (outside of littoral zone)	Downstream beach Motion Corps-entrance channel, to LA- local - Under docks most 'l to adjacent haach
(9) Are there organics present in the dredge m	aterial? to adjacent beach.
🗌 No	Wes-Very dark dredge mat 'I ment testing reports from under docks; likely organiz mat' during dredge operations? San Pilego River
If Yes please provide percentage and/or sedir	nent testing reports from under docks;
	13 from that
(10) Have there ever been issues with odor	during dredge operations? San Diego River
□ No	Yes watershed.
If Yes please describe Smell whe	mat placed on local bearback
small ones autor u)	mat'l placed on lacal beaches; lin a few days + Sand bleaches
out whin a couple we	eks. Residents de not complain.
(11) Do you have a permanent sand by-pass	people seem to
□ No	Yes
If Yes please describe	
(12) Wave conditions outside the marina and	aually range from: (Check min and max values)

	(12) Wave conditions	s outside the marina annually	range from: (Check min and max values)
$\Box 14 - 20 \text{ ft}$ $\Box >20 \text{ ft}$	2 - 8 ft 14 - 20 ft		8 – 14 ft ≥20 ft

. **X**

(13) Has long-term erosion occurred in the vicinity of the marina? (e.g. downstream beach, downstream bluff, etc.)

¥.

٠

No	Yes
	Location:
 (14) Is there significant sediment accumulation upstream jetty, etc.) No current needs are dready needs coming are dreadying matil watersheet (15) Is the littoral transport rate along the short 	
No	Yes
	Rate:
Longshore Direction: <u>horth</u> Cross-shore Mixed (17) Has there been or are there ongoing imp the marina (such as beach nourishment, gro	provements to address erosion in the vicinity of
🗌 No	Yes
If you feel that there are any additional details w free to comments below: \wedge	groin fields on upcoast ackpassing. which have not been provided above please feel deed ~7,500 cy w/in bay as complex), Placed to corrona del Mar beaches trucked to beaches. putting towels on it the


۰.

Dana Point Harbor

Dana Point, CA Owner: County of Orange Website: http://www.ocgov.com/ocgov/OC%20Dana%20Point%20Harbor

Summary:

- Infrequent dredging;
- Dredge material discharged at downcoast beach and small beach within harbor (on dry beach) and offshore;
- Dredge equipment used: hydraulic and clamshell.



Survey contact: David Rocha, Orange County Dana Point Harbor Department <u>DRocha@ocdph.com</u>

,		,,,,,,,,,,,,,,,,,,,,,,,,,,,,,,,,,,,,,,		
1	Dana	Point	Harbor	

David Rocha 4-7-11

This questionnaire is intended to describe the coastal processes, dredging demand, and dredging and disposal operation of your facility. Please fill out the questions below to the best of your ability and provide any additional details and information you feel is appropriate. Thank you for your time and information.

(1) What is the marina's average volume of dredge material per episode?									
\boxtimes	<80,000 CY		140,000 – 200,000 CY						
	80,000 – 140,000 CY		>200,000 CY						
(2) What is the average frequency of dredge episodes?									
	Annually		3-5 years						
	1-3 years	\boxtimes	>5 years						
(3)	Is the entire marina dredged in one episode?	?							
\boxtimes	No		Yes						
If no, please explain: Funding is not available to dredge entire harbor.									
(4)	Marina dredging is completed:								
\boxtimes	Mechanically	\boxtimes	Hydraulically						
Тур	e (e.g. Suction, Cutterhead, Clamshell, etc.)	С	ome portions by clam shell rain majority by hydraulic uction cutterhead						
(5) Additional Equipment used in the dredge and disposal operation: (check all that apply)									
\boxtimes	Scow		Crane						
	Crane	\boxtimes	Booster Pump						

Toyo Pump

 \boxtimes Other 2 miles of pipeline and tenders and tug

Bulldozer

 \boxtimes

1 month	\boxtimes	< 6 months
<3 months		< 9 months
		> 9 months
(7) Maintenance Dredging Depth is:		
□ < 10 ft	\boxtimes	< 15 ft
□ < 12ft		> 15 ft
(8) Where is dredge material disposed of?		
Nearshore waters	\boxtimes	Downstream beach
Offshore waters (outside of littoral zone)		Other
(9) Are there organics present in the dredge ma	itorial	2
L No	\boxtimes	Yes
If Yes please provide percentage and/or sedim	ient te	esting reports.
	luring	
 Have there ever been issues with odor d No If Yes please describe stopped in approx <u>completed. Sand o</u> 	luring M nd fr kimat dried	dredge operations? Yes - om anaerobic zone the odor sely 4 days after pumping was to white color.
 Have there ever been issues with odor d No If Yes please describe stopped in approx <u>completed. Sand o</u> 	luring M nd fr kimat dried	dredge operations? Yes - om anaerobic zone the odor sely 4 days after pumping was
 (10) Have there ever been issues with odor d No If Yes please describe stopped in approx completed. Sand of Completed. See at the second s	Iuring	dredge operations? Yes - om anaerobic zone the odor sely 4 days after pumping was to white color. A media contact info.
 (10) Have there ever been issues with odor d No If Yes please describe Had issue with sa stopped in approx completed. Sand of See and (11) Do you have a permanent sand by-passion 	Iuring	dredge operations? Yes - om anaerobic zone the odor sely 4 days after pumping was to white color. A media contact info.
□ No If Yes please describe Had issue with sa stopped in approx completed. Sand See at	Iuring	dredge operations? Yes - om anaerobic zone the odor sely 4 days after pumping was to white color. A media contact info.
 (10) Have there ever been issues with odor d □ No If Yes please describe Had issue with sa stopped in approx completed. Sand of See are are approxed. (11) Do you have a permanent sand by-passion No 	Iuring	dredge operations? Yes - om anaerobic zone the odor sely 4 days after pumping was to white color. A media contact info.
 (10) Have there ever been issues with odor d □ No If Yes please describe Had issue with sa stopped in approx completed. Sand of See at the second secon	Iuring M nd fr cimat dried dried ing sy	dredge operations? Yes - om anaerobic zone the odor sely 4 days after pumping was to white color. A media contact info. stem? Yes

\boxtimes	2 – 8 ft		8 – 14 f

· .

	14 – 20 ft		>20 f	ť			
(13) Has long-term erosion occurred in the vicinity of the marina? (e.g. downstream beach, downstream bluff, etc.)							
	No	\boxtimes	Yes				
		Loc	ation:	Capo Beach down coast of the harbor			
(14) Is there significant sediment accumulation outside of the marina? (e.g. upstream beach, upstream jetty, etc.)							
\boxtimes	No		Yes				
		Loc	ation:				
(15)			e know Yes	n?			
~		Rat					
(16) What is the dominant direction of littoral transport in the vicinity of the marina? Δ Longshore Direction: <u>north to South (West to east)</u>							
	Cross-shore Mixed						
(17) Has there been or are there ongoing improvements to address erosion in the vicinity of the marina (such as beach nourishment, groin fields, sea walls, etc.)?							
	No	\boxtimes	Yes				
lf Ye	· · ·	n no Swn	urish coas	, .			
If you feel that there are any additional details which have not been provided above please feel free to comments below:							



COUNTY OF ORANGE OCDANA POINT HARBOR *Brad Gross, Director* 24650 Dana Point Harbor Drive Dana Point, CA 92629

Telephone: (949) 923-2236 Fax: (949) 923-3792

FOR IMMEDIATE ATTENTION

OC DANA POINT HARBOR NEWS MEDIA/BOARD OFFICE CONTACT

TO: Media Contact List

FROM: Lisa Smith, Deputy Director

STAFF MEMBER CONTACTED: Lisa Smith, Deputy Director

DATE/TIME OF CONTACT: November 14, 2008

MEDIA INVOLVED: The OC Register

MEDIA REPRESENTATIVE/PHONE NO. Chris Danes 949-492-5135

Nature of Communication/Request:

To understand why the current pumping of sand onto Capo Beach has a foul odor and looks black.

Information Provided:

Explained the sand will stop omitting a foul odor and the appearance will improve once it has had a chance to dry. The sand on Baby Beach had the same smell and appearance until approximately 4 days after pumping was completed. Explained the testing that occurred prior to the dredging by SD Regional Water Quality Control Board and the Army Corps of Engineers, the testing that goes on during the dredging by the OC Health Department and OC Environmental Resource Services for bacteria, in addition to the testing occurring to verify consistency with original testing. All tests are performed according to the SD Water Quality Control Board and Army Corps of Engineers standards.

Chris indicated he would call back if he had additional questions.

Oceanside Harbor

Oceanside, CA Owner: Oceanside Harbor District Website: <u>http://www.ci.oceanside.ca.us/Datarelation.aspx?Content=204</u>

Summary:

- Annual dredging of entrance channel;
- Dredge material discharged at downcoast beach, in surf zone and on dry beach;
- Dredge equipment used: hydraulic.



Survey contact: Frank Quan, Oceanside Harbor District, FQuan@ci.oceanside.ca.us

71		
	Oceanside	Harbor

Frank Quan 3-30-11

Introduction

This questionnaire is intended to describe the coastal processes, dredging demand, and dredging and disposal operation of your facility. Please fill out the questions below to the best of your ability and provide any additional details and information you feel is appropriate. Thank you for your time and information.

(1) What is the marina's average volume of dredge material per episode	t is the marina's average volume of dredge mater	iai per episode
------------------------------------------------------------------------	--------------------------------------------------	-----------------

□<	80,000 CY	\boxtimes	140,000 – 200,000 CY	
	80,000 – 140,000 CY	<u> </u>	200,000 CY	
(2) \	What is the average frequency of dredge ep	isodes	5?	
\boxtimes	Annually		3-5 years	
	1-3 years	<u> </u>	5 years	
(3)	Is the entire marina dredged in one episode?	?		
\boxtimes	No		Yes	
lf nc	o, please explain: Only the entrance		oppolio drodaod	
ii iic	only the entrance	e cn	annel is dredged.	
(4)	Marina dredging is completed:			
	Mechanically	\boxtimes	Hydraulically	
Type (e.g. Suction, Cutterhead, Clamshell, etc.)		Dredging in Oceanside is an Army Corps of Engineers project and is awarded to the lowest responsible bidder.		
	• • • • • • • • • • • • • • • •			
(5) /	Additional Equipment used in the dredge and	d disp	osal operation: (check all that apply)	
\boxtimes	Scow	\boxtimes	Crane	
\boxtimes	Crane	\boxtimes	Booster Pump	

Bulldozer		Toyo Pump
-----------	--	-----------

Other _____

 \boxtimes

(6) Dredging duration is:

÷

⊠<1 month	☐< 6 months				
□<3 months	□< 9 months				
	> 9 months				
(7) Maintenance Dredging Depth is:					
□ < 10 ft	< 15 ft				
□< 12ft	⊠> 15 ft				
(8) Where is dredge material disposed of?					
Nearshore waters	🛛 Downstream beach				
Offshore waters (outside of littoral zone)	Other				
(9) Are there organics present in the dredge material? \Box No \Box Yes - marine life					
If Yes please provide percentage and/or sedin	lent testing reports.				
(10) Have there ever been issues with odor during dredge operations?					
□ No	🛛 Yes				
If Yes please describe Several complation of the second se	aints from seasonal residents				
(11) Do you have a permanent sand by-passing system?					
🖾 No	Yes				
If Yes please describe					

(12) Wave conditions outside the marina annually range from: (Check min and max values)

$\[2 - 8 \] ft$ $\[14 - 20 \] ft$	□ 8 – 14 ft □>20 ft				
(13) Has long-term erosion occurred in the vicinity of the marina? (e.g. downstream beach, downstream bluff, etc.)					
□ No	Yes Location: Entire length of city.				
(14) Is there significant sediment accumulation upstream jetty, etc.)	on outside of the marina? (e.g. upstream beach,				
□ No	Yes				
	Location:				
(15) Is the littoral transport rate along the sho					
No No	Yes Rate:				
 (16) What is the dominant direction of littoral transport in the vicinity of the marina? Longshore Direction:					
Longshore Direction: Cross-shore Mixed	Unknown				
Longshore Direction: Cross-shore	Unknown				
 Longshore Direction: Cross-shore Mixed (17) Has there been or are there ongoing imp the marina (such as beach nourishment, group) 	Unknown provements to address erosion in the vicinity of in fields, sea walls, etc.)?				
 Longshore Direction: Cross-shore Mixed (17) Has there been or are there ongoing imp the marina (such as beach nourishment, group) No 	 ☑ Unknown brovements to address erosion in the vicinity of in fields, sea walls, etc.)? ☑ Yes Ment 				
 Longshore Direction: Cross-shore Mixed (17) Has there been or are there ongoing importe the marina (such as beach nourishment, growthe marina (such as beach n	 ☑ Unknown brovements to address erosion in the vicinity of in fields, sea walls, etc.)? ☑ Yes Ment 				

*

≪..

Mission Bay

San Diego, CA Owner: City of San Diego Website: <u>http://www.sandiego.gov/park-and-recreation/parks/missionbay/</u>

Summary:

- Infrequent dredging;
- Dredge material discharged at <u>up</u>coast beach, on dry beach;
- Dredge equipment used: hydraulic.



Survey contact: Paul Jacob, Parks and Recreation Dept, City of San Diego <u>PJacob@sandiego.gov</u>

of San Diego X Via phone interview Mission Bay Introduction This questionnaire is intended to describe the coastal processes, dredging demand, and

dredging and disposal operation of your facility. Please fill out the questions below to the best of your ability and provide any additional details and information you feel is appropriate. Thank you for your time and information.

(1)	What is the marina's average volume of dr	edge material per episode	?
	<80,000 CY	140,000 – 200,00	
	80,000 – 140,000 CY	>200,000 CY	-550K cy
(2)	What is the average frequency of dredge e	pisodes?	
	Annually	3-5 years	
	1-3 years	>5 years 🛛 🥰	Since 1984
(\mathbf{a})		. 0	

(3) Is the entire marina dredged in one episode? VZI Yes entrance channel, querva Basin, et al 2 did not area where No If no, please explain: Funding not enough (4) Marina dredging is completed: Suction/Cutterhead Beach 1. Hydraulically Mechanically Type (e.g. Suction, Cutterhead, Clamshell, etc.) placed on Mission Beach near residences (5) Additional Equipment used in the dredge and disposal operation: (check all that apply) Scow Crane Crane Booster Pump Bulldozer Toyo Pump no other Other ego mit

(6) Dredging duration is:

* Parks + Rec Dept responsible for dredging inland of bridge; Corps responsible for seaward of bridge.

<1 month < 6 months <3 months < 9 months face slope to to t 12' MS > 9 months (7) Maintenance Dredging Depth is: < 10 ft < 15 ft ✓ > 15 ft < 12ft Const (8) Where is dredge material disposed of? Upcoast ______ Downstream beach _ north of Nearshore waters Other Offshore waters (outside of littoral zone) (9) Are there organics present in the dredge material? Yes No No If Yes please provide percentage and/or sediment testing reports. - not quantified (10)Have there ever been issues with odor during dredge operations? No No 🖾 Yes If Yes please describe <u>Smell</u> <u>hasted a couple of days, episodically</u> <u>"Alischarge on beach</u> <u>hasted a couple of days, episodically</u> <u>Smell went away completely quickly after construction completed.</u> (11) Do you have a permanent sand by-passing system? No \square Yes If Yes please describe (12)Wave conditions outside the marina annually range from: (Check min and max values) 2 – 8 ft $8 - 14 \, \text{ft}$ 14 – 20 ft >20 ft * not enough area on downcoast beach to place dredge quantity.

Hough Mission Beach did get nourishment sand as part OF SANDAG project. Has long-term erosion occurred in the vicinity of the marina? (e.g. downstream beach, (13) downstream bluff, etc.) X No - San Diego River [Yes feeds down coast beaches Location: (e.g. Ocean Beach) Is there significant sediment accumulation outside of the marina? (e.g. upstream beach, (14)upstream jetty, etc.) X Yes - but mat'l does get Location: <u>thru</u> jetty. No (15) Is the littoral transport rate along the shoreline known? Yes 🛛 No \square Rate: What is the dominant direction of littoral transport in the vicinity of the marina? (16)Direction: North to South Longshore Cross-shore Mixed \square Unknown Has there been or are there ongoing improvements to address erosion in the vicinity of (17)the marina (such as beach nourishment, groin fields, sea walls, etc.)? SARIDAG Yes 🖌 No If Yes please describe If you feel that there are any additional details which have not been provided above please feel free to comments below:

Tweed River Harbor

Queensland, Australia Owner: Queensland Government, NSW Land and Property Management Authority Website: <u>http://www.tweedsandbypass.nsw.gov.au/</u>

Summary:

- Year-round sand bypassing operation;
- Dredge material discharged on downcoast beaches;
- Dredge equipment used: permanent bypass system comprised of sediment intake jetty upcoast of harbor entrance and hydraulic discharge pipes to downcoast beaches;
- Prior to sand bypassing system, material removed in entrance via hopper dredge and deposited in nearshore.



Survey contact (done via website information): <u>http://www.tweedsandbypass.nsw.gov.au/</u>

4-15-11 Tweed River Harbor, Australia KG via website info Introduction This questionnaire is intended to describe the coastal processes, dredging demand, and dredging and disposal operation of your facility. Please fill out the guestions below to the best of your ability and provide any additional details and information you feel is appropriate. Thank you for your time and information. (1) What is the marina's average volume of dredge material per episode? <80,000 CY 140,000 - 200,000 CY 🔀 >200,000 CY 80,000 - 140,000 CY (2) What is the average frequency of dredge episodes? Annually 3-5 years 1-3 years >5 years (3) Is the entire marina dredged in one episode? N/A No Yes If no, please explain: Bypessing Initial phase vi Suction dred 2 Cond phase 2- poline onto (4) Marina dredging is completed: pumped Viz P K Hydraulically uppe Mechanically Type (e.g. Suction, Cutterhead, Clamshell, etc.) Sand collection Sand trap in conjunction w/ ten submerced (5) Additional Equipment used in the dredge and disposal operation: (check all that apply) damao. beaches. Scow Crane Crane **Booster Pump** Bulldozer Toyo Pump here system-see above here series w/ four potential outlet locations Other Unique

(6) Dredging duration is:

<1 month <3 months	< 6 months 9 months \$9 months - year - round		
(7) Maintenance Dredging Depth is:	V		
□ < 10 ft □ < 12ft	□ < 15 ft □ > 15 ft		
(8) Where is dredge material disposed of?			
Nearshore watersOffshore waters (outside of littoral zone)	Downstream beach - Four outlets.		
(9) Are there organics present in the dredge matrix M No - not noted although M	entions Sand is initially a grey colo I Yes of then bleaches out.		
If Yes please provide percentage and/or sedim	ent testing reports.		
(10) Have there ever been issues with odor d	uring dredge operations?		
No	T Yes		
If Yes please describe			
-			
(11) Do you have a permanent sand by-passi			
If Yes please describe See above	-,		
	ually range from: (Check min and max values)		
□ 2 – 8 ft	□ 8 – 14 ft		
□ 14 – 20 ft □ >20 ft			

• •

(13) Has long-term erosion occurred in the vicinity of the marina? (e.g. downstream beach, downstream bluff, etc.)

X Yes Location: downcoast beaches

(14) Is there significant sediment accumulation outside of the marina? (e.g. upstream beach, upstream jetty, etc.)

No No

No

No No

×,	Yes			j	
Loca	tion:	MPO	oast	beau	h

(15) Is the littoral transport rate along the shoreline known?

¥es Rate: <u>500 K m³/yr ≈650 K</u> cy/yr

(16) What is the dominant direction of littoral transport in the vicinity of the marina?

Longshore	Direction: <u>Nt</u>	orth to	South	
Cross-shore		Vixed		Unknown
	een or are there ong h as beach nourishr			erosion in the vicinity of c.)?
🗌 No	7		Yes	
If Yes please descri	, be			
If you feel that there free to comments be		details which ha	ive not been pro	ovided above please feel

\$23.3 M System cost in 2001

Sand Bypassing the Tweed River Entrance:

An Overview

Alan Dyson

Project Director (NSW), Tweed River Entrance Sand Bypassing Project New South Wales Department of Land & Water Conservation PO Box 3720 Parramatta 2124 AUSTRALIA E-mail: adyson@dlwc.nsw.gov.au

Stephen Victory

Project Director (Queensland), Tweed River Entrance Sand Bypassing Project Queensland Environmental Protection Agency QGHL, 27 Quinlan Street Deagan 4017 AUSTRALIA E-mail: Stephen.Victory@env.qld.gov.au

Tom Connor

Project Manager, Tweed River Entrance Sand Bypassing Project Brown and Root Services Asia Pacific Pty Ltd 299 Coronation Drive Milton 4064 AUSTRALIA E-mail: tom.connor@halliburton.com

Abstract

The entrance bar of the Tweed River has historically been a concern for navigators. Extensions to the river entrance walls were built in the early 1960s to improve the situation. This was relatively successful for a period, but over time sand accreted on the beach to the south of the entrance and, as sand began to pass the entrance again, a new bar developed seaward of the old During this transition period, extensive bar. erosion occurred on beaches to the north. As the Tweed River is in NSW and the affected beaches are in Queensland, the problems were jointly addressed. A solution was agreed that involved artificially bypassing sand from south of the entrance area to the Queensland beaches.

From the start of work in 1995 until the permanent sand bypassing system began operations in May 2001, 3.6 million cubic metres of sand were dredged from the entrance and used to nourish the beaches to the north. This restored the condition of the southern Gold Coast beaches to their former condition and gave some relief to boat operators.

A permanent system, which has the capacity to move the full littoral transport through pipelines placed under the river and below ground, was built in 14 months and commissioned in May 2001, after the channel was again cleared.

The sand bypassing system is an environmental sustainable method of maintaining the improved beach and navigation conditions.

1. Introduction

The breakwaters at the entrance to the Tweed River were extended in the early 1960s to improve navigation conditions. Navigation conditions improved as a result of the works, but this improvement did not last. Sand accreted to the south of the entrance and, as sand began to pass the entrance again, a new bar formed and navigation conditions worsened.

Beaches to the north eroded to an extent that sea walls were constructed to protect property and infrastructure. They had not fully recovered by the early 1990s, despite the construction of groynes and associated beach nourishment works.

Studies showed that there is a net littoral drift of about 500,000 m^3 a year to the north at this site, and that the interruption of this sand movement by the walls could account for much of this erosion.

2. Interstate Agreement

As the Tweed River entrance is near the border between NSW and Queensland, the problems became a matter for extensive negotiations between the two States. These led to an agreement to undertake a joint project with the following aims:

- establish and maintain an improved navigable entrance to the Tweed River; and
- place an initial quantity of sand on the southern Gold Coast beaches to restore their amenity, and then provide a continuous supply of sand to those beaches,

The agreed solution, which satisfied these objectives, was to artificially move sand from the entrance area to the Queensland beaches.

The work was to be carried out in two stages:

- dredge sand from the entrance and use it to restore the beach profile by placing a net 2.55 million m³ of sand, and
- develop a permanent sand bypassing system, to collect sand from the southern side of the Tweed River entrance and transport it to the Queensland beaches in perpetuity.

The agreement was ratified by acts of parliament in each state.

3. Initial Dredging and Nourishment

The beaches of the Southern Gold Coast were substantially depleted and navigation conditions were poor when the agreement was reached between the States. Consequently, it was considered desirable to dredge the bar and restore the southern beaches of the Gold Coast as a matter of priority before the construction of the sand bypassing system.

An environmental impact assessment study established the benefit of undertaking this work, and led to the granting of planning approvals.

A contract was awarded to Dredeco Pty Ltd and work commenced in April 1995. A large trailing suction dredge moved about 1.5 million m^3 in a period of 5 weeks. Placement of 600,000 m^3 of sand on the upper beaches from Rainbow Bay in the east to North Kirra in the West was achieved by pumping from a bow pipe through a specially constructed pipeline. This provided an immediate benefit to beach users.

An additional 900,000 m^3 was placed in the nearshore area to provide a foundation to maintain the improvements. While the use of a large dredge was economical, the large volume in each load deposited resulted in an uneven bed surface that adversely affected surfing conditions for several months.



Figure 1 – Bed level changes (April 1995 – January 2001)

Dredging of the river entrance to improve navigation was carried out by shallower drafted vessels. During this work, the placement area was extended to include an area to the east of Snapper Rocks (See Figure 1). This area was under consideration for the primary outlet for the fixed sand bypassing system and is a location from which sand moves naturally to feed the upper beaches of the southern Gold Coast. This placement area also provided shorter travel distances for the dredges and was supported by the surfing community. The placement in this area proved successful and led to further use of this area in later dredging campaigns.

In August 1997, McQuade Marine was contracted for a second dredging and nourishment campaign. No sand was placed on the upper beach as the upper beach conditions were still in a good condition. However, about 40,000 m³ of sand were placed in very shallow water. The Snapper Rocks (East) location was targeted for a larger proportion of the placement volume. The navigation channel was cleared and 800,000 m³ of sand were placed over a 9 month period.

Further dredging was carried out in conjunction with the construction of the sand bypassing system (refer Section 4). Less sand could be placed at Snapper Rocks East during this campaign, as the permanent system was being constructed to discharge sand to this area. The nearshore nourishment area was designed to have contours similar to those that existed prior to the extension of the Tweed River breakwaters. A total of $600,000 \text{ m}^3$ was placed to this design between April 2000 and June 2001.

Over a six year period, a total of 3.6 million m^3 of sand was taken from the entrance and placed on the beaches at a cost of \$17M. The net result was an increase of over 2.5M m^3 of sand in the beach profile, as shown in Figure 1. Details of this dredging and beach nourishment work are in Boswood et al, 2001, and information on dredge supervision is in Cummings et al, 2001.

4. Fixed Sand Bypassing System

The second stage of the project is to maintain good navigation conditions at the entrance to the Tweed River and to provide a continuous supply of sand to the beaches of the southern Gold Coast at a rate consistent with the natural processes in order to maintain their recreational amenity.

4.1. Procurement

As the project was innovative, and the technology uncertain, it was thought that it would be desirable for the sand bypassing system to be run by the private sector to limit the need for day to day involvement of the two Governments. The involvement of the private sector was a difficult task for the size of the project because of the large variability in the coastal processes, and hence the risks associated with the undertaking.

It was decided that the risk could best be shared by involving a private sector partner in a longterm agreement in which payment would be related to the performance of the system.

A call was made for expressions of interest in 1997 to obtain information about technologies that might be used by proponents in order to ensure that all probable options were considered in the environmental studies.

A Call for Proposals, made in October 1997, attracted 10 submissions. Two firms were then chosen to forward detailed proposals. These were received in November 1998.

A selection panel reviewed and evaluated the detailed proposals against a number of predetermined criteria and recommended that negotiations be held with a consortium led by McConnell Dowell Constructors (Aust) Pty Limited to design, build and operate a system until September 2024.

These negotiations were successful, and performance based contracts were signed in December 1999. More information on this process is in Dyson *et al* (1999).

4.2. Planning Approval

Environmental Impact Assessment Studies (Hyder et al, 1997) were carried out prior to a decision on design, as it had been decided to obtain development approval before selecting a company to design, construct and operate the system.

Apart from predicting a deeper entrance and improved stability and amenity of the southern Gold Coast beaches (with resultant positive economic and community benefits), the environmental studies predicted the following:-

- A change in the shape, alignment and surf quality of Duranbah Beach (immediately to the North of the entrance),
- Increased wave activity on the entrance walls,
- Insignificant changes to tides, floods and storm surge propagation in the Tweed River,
- Improved water quality within the river.

Planning approval was finally obtained in July 1998.

4.3. Design

The permanent system collects sand with 11 jet pumps supported from a pier located about 250 m south of the southern breakwater. Up to five jet pumps are operated at a time, powered by high pressure water collected from the river. The sand and water mixture is then pumped under the Tweed River to the required outlet at Snapper Rocks East, Snapper Rocks West, Kirra Point, or Duranbah Beach (See Figure 2). Two pumps in series are used to move sand the larger distance to Kirra Point. The quantity of sand pumped is measured using a magnetic flow meter in conjunction with a nuclear densometer.

The system also provides for moving sand from the bar from time to time using trailer suction dredges. The frequency of such dredging will depend on the overall efficiency of the permanent system and the occurrence of storm events, which may overwhelm the jetty sand collection unit and allow some sand to "escape".

4.4. Construction

The jetty was built using land based plant and a cantilevered pile driving rig that moved seaward at the completion of each headstock. The final deck and handrails were completed as the work progressed.

The flume and other pipework were built after the jetty was completed. The jet pumps and control gear were installed last of all.

The pump and control building was built concurrently with the jetty. The site required dewatering, as the pumps are located in a basement. A 400mm polyurethane lined steel pipeline was placed under the Tweed River using horizontal directional drilling technology.

A 150mm borehole was drilled through fine sands and fractured greywacke, and this was reamed out to a final diameter of 750mm. The slurry pipeline and an electrical conduit were then drawn through the tunnel.

The other pipelines were placed in trenches in a conventional manner. Care was taken to bund and treat some material with potential acid sulfate soil properties. Particular care was taken in the construction of the outlet at Snapper Rocks West to ensure that it did not impact on the natural scenic beauty of the area.

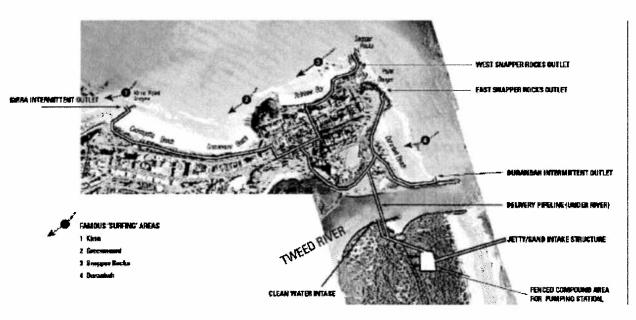


Figure 2 – Layout of Sand Bypassing System

The sand bypassing system pumped its first sand on 27 February 2001. All contract conditions were satisfied in a little over 14 months, which was within the required time period.

The system cost \$23.3M. This was paid for with promissory notes, which are redeemable over a 12 year period so long as the system is complying with performance specifications.



Jetty under construction

4.5. Commissioning

Sand was placed at the primary outlet at Snapper Rocks East during the commissioning tests. The contractor was required to pump 120,000 cubic metres in 30 days and 11,500 cubic metres in a 24 hour period. The 30 day quantity was delivered within the time period and the 24 hour test was complied with a few days later. In the first instance, beach sand around the jet pumps appeared to be compacted and did not form cones of the size predicted. This reduced the efficiency of the sand trap, particularly at low tide.

Commissioning was completed on 4 May 2001, after the navigation channel was cleared and operation plans were finalised.

4.6. Operations

If sand passes the collection system and settles in the entrance channel, the operator may be required to dredge the material, but still receive payment at the same unit rate. Hence, the operator is expected to pump as much sand as possible within environmental constraints (mainly the limit on beach retreat at the jetty). Once the beach at the jetty has receded, the operator will pump or dredge an amount of sand equal to the net longshore transport supply. Hence, the system is expected to provide sand at a rate consistent with the natural processes.

The bypass is normally operated at night using a computerised control system, which arranges cycling between jet pumps (and backwashes) using slurry density data measured at each pump.

Most of the sand will be pumped to the primary outlet at Snapper Rocks East, from where it will move under natural processes around Snapper Rocks to the target beaches. However, it is proposed to place sand at Kirra Point and Duranbah Beach during February and March (the peak season for longshore transport) in order to smooth the supply of sand. Following the successful completion of the commissioning tests, 67,000 m³ of sand was pumped to the temporary outlet at Duranbah Beach, which had been badly eroded by storms.

4.7. Environmental Monitoring

Extensive monitoring is being carried out in a number of areas, as follows:

- Surveys are taken of nearshore areas, beaches and the Tweed River.
- Surf quality at Duranbah and other beaches.
- Offshore wave height and direction is measured, wave activity on training walls is monitored, and breakwaters are monitored to detect any movement in armour stones.
- The tidal range in the Tweed River is measured and analysed to detect any changes.
- Mangroves and wetlands are monitored.
- Little Terns and other avifauna are monitored.

The purpose of this monitoring is to detect any adverse environmental impacts, should they occur, and allow remedial action to be undertaken.

4.8. Public Consultation

The project is extremely important for the communities of the area with interest in boating, surfing, beach recreation and tourism. While the usual consultation process was undertaken during the environmental impact assessment process, of greater importance was the consultation and media involvements once the project became a reality with the construction phase. The pro-active and reactive efforts during this phase were considerable but it can also be said that the outcomes of that process benefited the project in terms of modifications suggested by the public and their greater knowledge, and 'ownership' of the final outcome. Further information on this aspect of the work are in Foster et al, 2001.

4.9. Public Access to Jetty

During the course of construction, some fishermen asked Tweed Shire Council if they could access the jetty when completed. Council approached the NSW State Government, which agreed to assist in financing this development if a number of outstanding issues can be satisfactorily resolved. At the time of writing, public comment had been invited.

5. Conclusions

The project has been complex, because of the multiple objectives, the risk issues and the number of active stakeholders.

Beach nourishment has restored the beaches of the southern Gold Coast to their former glory, and the associated entrance dredging improved navigation conditions.

The uncertainty associated with coastal processes made it difficult to reach a long term agreement with the private sector that was compatible with the multiple objectives of the project, the formal agreements already reached between the two states and the conditions imposed with planning approvals. However, the performance based contract signed by the two state governments and the private sector may be expected to achieve these aims and ensure the efficient management of the sand bypassing system.

The permanent system was constructed and commissioned on time, and is operating well.

The entrance has again been cleared, and navigation conditions are expected to be more reliable now that the sand bypassing system is operating.

The constant supply of sand is expected to keep the southern Gold Coast beaches in good condition.

6. References

Boswood P., Victory S. and Lawson S. (2001), Placement Strategy and Monitoring of the Tweed River Entrance Sand Bypassing Project Nourishment Works. Paper to be presented to Conference on COASTS & PORTS 2001, Gold Coast.

Colleter, G., Cummings P., Aguilar, P., Walters, R. and Boswood P. (2001), *Monitoring of Tweed River Entrance Dredging and Beach Nourishment*. Paper to be presented to Conference on COASTS & PORTS 2001, Gold Coast.

Dyson, A., Murray, R., and Connor, T. (1999), Sand Bypassing the Tweed River: Insights into Coastal, Approval and Procurement Processes, Proceedings of the 14th Australian Conference on Coastal and Ocean Engineering, I.E. Aust, Perth.

Foster M., Cummings P., Connor T., Dyson A., Victory S. and McMahon J. (2001), *Community Consultation for the Tweed River Entrance Sand Bypassing Project.* Paper to be presented to Conference on COASTS & PORTS 2001, Gold Coast.

Hyder Consulting Pty Ltd, Patterson Britton & Partners Pty Ltd and WBM Oceanics Australia Joint Venture (1997), Tweed River Entrance Sand Bypassing Project, Permanent Bypassing System, Environmental Impact Statement - Impact Assessment Study, Sydney.

Lawson S., McMahon J. and Boswood P., (2001), Environmental Management of the Construction and Operation of a Sand Bypassing System at the Tweed River Entrance. Paper to be presented to Conference on COASTS & PORTS 2001, Gold Coast.

APPENDIX D

OBSERVATIONS OF RECREATIONAL USE OF BEACH

DURING NOURISHMENT OPERATIONS



1. Beach Replenishment Underway



2. Beach Replenishment Including Tractor Operations Underway



3. Peninsula Formation Due to Surfzone Disposal





4. Beach Replenishment Underway



5. Pipeline on Beach



6. Pipeline on Beach

APPENDIX E

POTENTIAL MODIFICATIONS

SPECIAL EQUIPMENT



Mud Gas Separator

From Wikipedia, the free encyclopedia

Mud Gas Separator is commonly called a **gas-buster** or **poor boy degasser**. It captures and separates large volume of free gas within the drilling fluid. If there is a 'KICK'' situation, this vessel separates the mud and the gas by allowing it to flow over baffle plates. The gas then is forced to flow through a line and vent it to a flare. A 'KICK'' situation happens when the annular hydrostatic pressure in a drilling well temporarily (and usually relatively suddenly) falls below that of the formation, or pore, pressure in a permeable section downhole, and before control of the situation is lost.

It is always safe to design the mud/gas separator that will handle the maximum possible gas flow that can occur.^{[1][2]}



- 1 Types of Mud/Gas Separators
- 2 Principle of operation
- 3 See also
- 4 Notes

Types of Mud/Gas Separators

The principle of mud/gas separation for different types of vessels is the same.^[3]

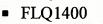
- Closed bottom type
- Open bottom type
- Float type

According to pedestal or base type there are

- Fixed type
- Elevating type

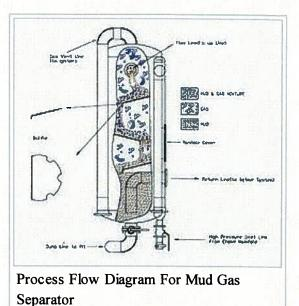
Poor boy degasser in China is usually named according to vessel diameter. So the type also including

- FLQ800 or ZYQ800
- FLQ1000
- FLQ1200





Mud Gas Separator capable of handling 1000-1500gpm



Usually, the degasser type or configuration is customizable

Principle of operation

The principle behind the **mud gas separator** is relatively simple. On the figure, the mud and gas mixture is fed at the inlet allowing it to impinge on a series of baffles designed to separate gas and mud. The free gas then is moved into the flare line to reduce the threat of toxic and hazardous gases and the mud then discharges to the shale shaker and to the tank.

See also

Mud systems

Notes

- 1. ^ Dilling Fluids Processing Handbook ISBN 0-7506-7775-9
- 2. ^ Mud Equipment Manual ISBN 0-87201-614-5
- 3. ^ SPE Drilling Engineering, December 1991

Retrieved from "http://en.wikipedia.org/w/index.php?title=Mud_Gas_Separator&oldid=456566541" Categories: Drilling technology

- This page was last modified on 20 October 2011 at 19:52.
- Text is available under the Creative Commons Attribution-ShareAlike License; additional terms may apply. See Terms of use for details.
 Wikipedia® is a registered trademark of the Wikimedia Foundation, Inc., a non-profit organization.



Enhanced Self-Priming Pump UPM, UPS types (PAT.)

YOKOTA Top page & Site map Contact us

Suction and transfer of liquid containing foam or high viscosity liquid



Patented in Japan, U.S.A., other

Bore 50-250mm Total head 10-60m Capacity 0.1-8m³/min

The YOKOTA Enhanced Self-Priming Pump is a volute pump with an interlocked water-air separating impeller and a vacuum pump.

The mixture of water and air gathered in the center of the volute pump is centrifugally separated by rotation of the water-air separating impeller and only the air is drawn out by the vacuum pump. Therefore the volute pump always operates under the highest vacuum condition, and shows stable and supreme pumping performance without being blocked by the incoming air or cavitation.

It is probably the only horizontal shaft type volute pump in the world which is capable of continuous suction and transfer of liquids containing high viscosity sediment materials and air (i.e., gas-solid-liquid multiphase flow).

UPM type: Vacuum pump built-in type UPS type: Vacuum pump mounted type UPS type: Vacuum pump separate type

Unique features

- Capable of continuous suction and transfer of liquids containing high viscosity sediment materials and air (gas-solid-liquid multiphase flow).
- Universal pump which is also capable of continuous suction and transfer of liquids containing solid, such as food materials, muddy water containing gravel, and sewage containing empty cans.
- Enhanced self-priming type which needs no priming even at initial operation after installation.
- The intake piping can be constructed in many ways such as with waved pipes or across embankments, and so on.
- Due to rational construction, the pump is highly reliable, maintenance is easy, and economical automatic operation is possible.

A wide variety of materials are available, including FC, CAC, SCS and YOKOTA's corrosion and

wear resistant special stainless steel casting (YST), to meet the needs of various kinds of liquid.

 Image: Contract of the state of the sta

Principle (PAT.) Try and see its excellent performance.

- 4: Main impeller
- 5: Water-air separating impeller
- 6: Return passage
- 14: Vacuum pump impeller

The water-air separating impeller 5 is installed between the volute pump and the vacuum pump.

When operation is started, the main impeller 4 races and the vacuum pump 14 operates, eliminating the air in the suction pipe.

When the air is eliminated and a vacuum level close to the suction head is reached, the pumping liquid flows into the pump casing, and is discharged by the main impeller 4.

The mixture of water and air in the center is drawn by the vacuum pump 14, goes behind the main impeller and reaches the water-air separating impeller 5.

The water-air separating impeller separates the water from the air by centrifugal force.

The water returns to the suction mouth through the return passage 6, and only the air gathered in the center is drawn out by the vacuum pump 14.

Therefore the volute pump always operates under the highest vacuum condition, and is not blocked by the incoming air at the pump suction mouth or the main impeller.

Applications

UPM type

Transferring food materials:

Transferring chemical liquids:

Sauce, Soy sauce, Stock, Ketchup, Unrefined sauce, Liquor, Seaweed, Fluid of other raw materials, other

Phosphate slurry, Formalin, Ammonia, Caustic soda, Light oil, Heavy oil, Concentrated sulfuric acid, Ketone, Acrylic ester, Volatile liquids such as ethylene glycol, Gas-containing liquid, Polypropylene powder,

Pellets, other

Loading and unloading for tankers: Aniline, Nitrobenzene, Acetic acid, Nitric acid, other (cargo oil pumps
for cargo transfer and stripping for tankers, ballast pumps, bilge pumps)Sludge drainage:Sludge, Pulp waste water, Muddy water, Human waste, Pulverized
coal sludge, Sewage, otherEarth excavation:Muddy sand, Seawater, Muddy water containing gravel, other (pumps
for reverse circulation, non-clogging dredging pumps, sand pumps)Sealed (Vacuum) tank extraction:Pure water, Chemical liquid, otherDefoaming air-containing liquid:Foam latex liquid, Foam starch liquid, Normal paraffin fermenter liquid,
Lubricants, hydraulic oil, cutting oil, otherOther:Hydropower snow transport (For details, please refer to "Current
Topics: Snow Removal and Snow Melting".)

Example applications and installations

For transferring food

1 A A


More details >





For chemical tankers

More details >



For sewage

For defoaming


More details >



For reverse circulation

More details >

More details >





Defoaming and degassing pumps with intensified water-air separation capability are also available. For details, please refer to Defoaming Pump, Defoaming Equipment UPSA type Degassing Pump, Degassing Equipment ASP type

 Features
 Structure
 Technical data
 Selection & Dimensions
 Inquiry form

© Yokota Manufacturing Co., Ltd. Tel: +81 82-241-8672 E-mail: vokota@aquadevice.com

Terms of Use



moffatt & nichol

2185 North California Blvd., Ste 500 Walnut Creek, CA 94596 (925) 944-5411